

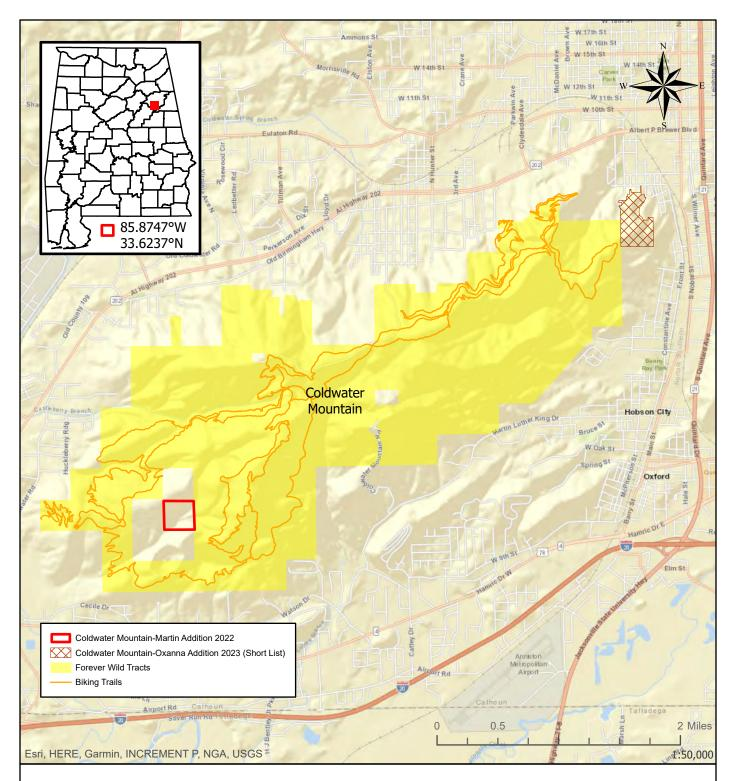
#### **BLACKWATER RIVER SOA-CLAPPER ADDITION**

~27 acres

Baldwin County T07S R06E Lillian USGS Quadrangle

This map is for general overview information purposes only and, accordingly, should not be utilized or otherwise relied upon for any purpose. The Alabama Department of Conservation and Natural Resources and its affiliates assume no responsibility for any inaccuracies as to boundary lines, parcel ownership or other information contained within or depicted on the map.

Jo.Lewis 7/19/2023



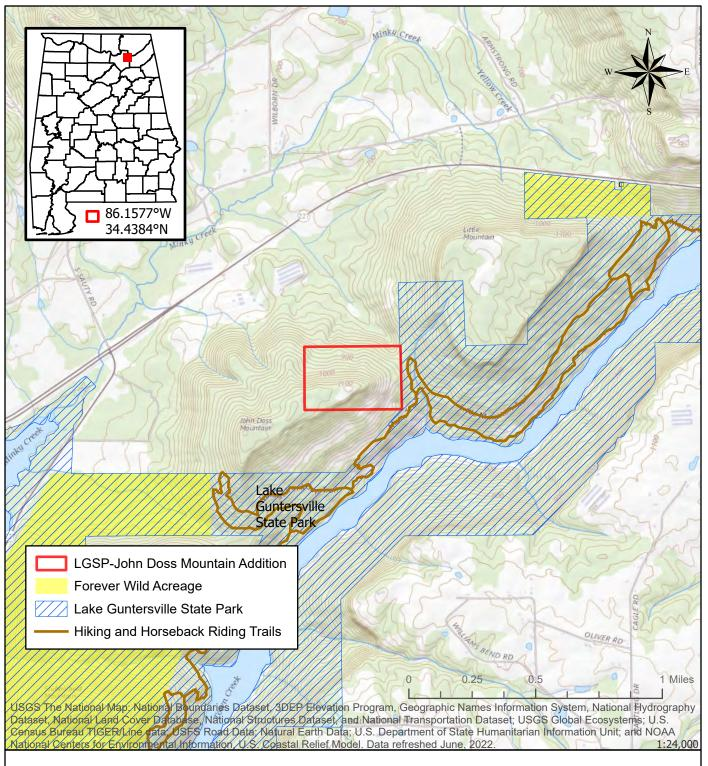
## **COLDWATER MOUNTAIN-MARTIN ADDITION 2022**

~37 acres

Calhoun County T16S R07E Mumford USGS Quadrangle

This map is for general overview information purposes only and, accordingly, should not be utilized or otherwise relied upon for any purpose. The Alabama Department of Conservation and Natural Resources and its affiliates assume no responsibility for any inaccuracies as to boundary lines, parcel ownership or other information contained within or depicted on the map.

Jo.Lewis 4/13/2023



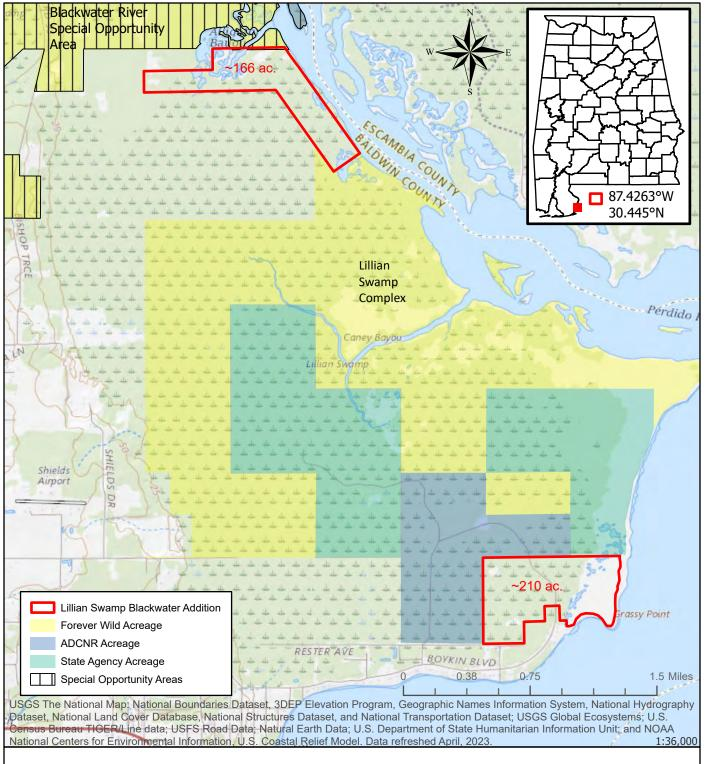
## LAKE GUNTERSVILLE SP-JOHN DOSS MOUNTAIN ADDITION

~60 acres

Marshall County T07S R05E Columbus City USGS Quadrangle

This map is for general overview information purposes only and, accordingly, should not be utilized or otherwise relied upon for any purpose. The Alabama Department of Conservation and Natural Resources and its affiliates assume no responsibility for any inaccuracies as to boundary lines, parcel ownership or other information contained within or depicted on the map.

Jo.Lewis 3/29/2023



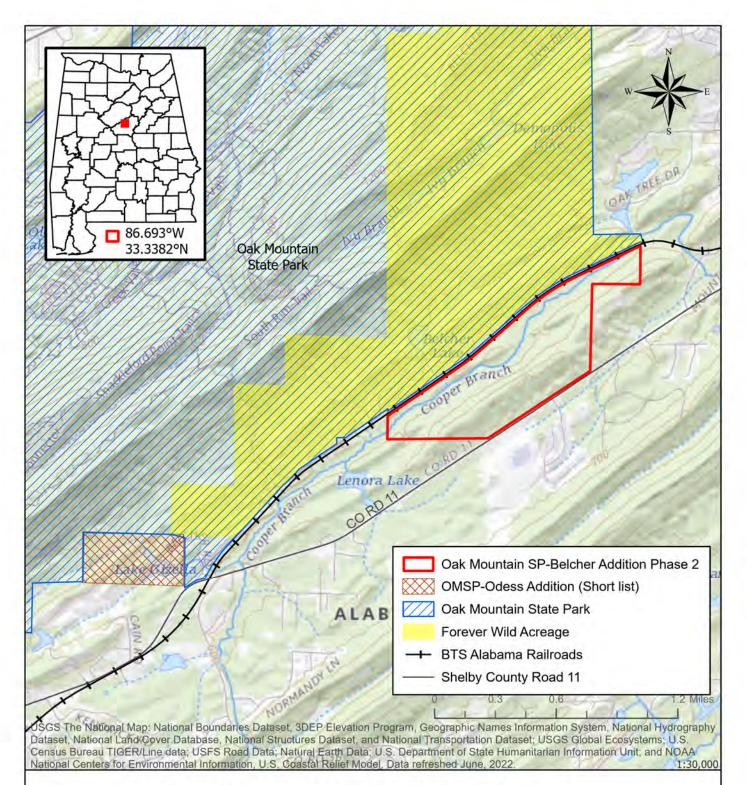
# LILLIAN SWAMP BLACKWATER ADDITIONS

~376 acres

Baldwin County T07S R06E Lillian USGS Quadrangle

This map is for general overview information purposes only and, accordingly, should not be utilized or otherwise relied upon for any purpose. The Alabama Department of Conservation and Natural Resources and its affiliates assume no responsibility for any inaccuracies as to boundary lines, parcel ownership or other information contained within or depicted on the map.

Jo.Lewis 7/24/2023



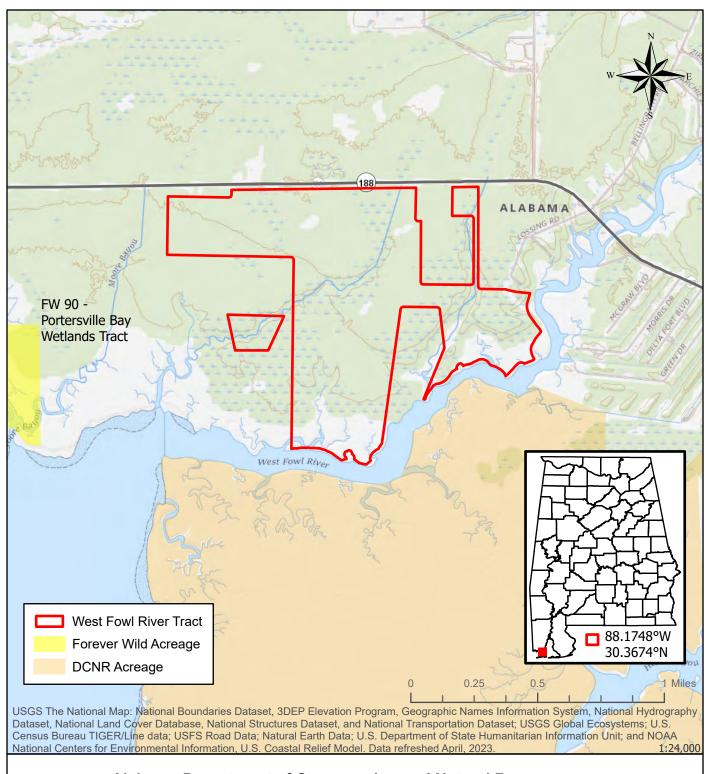
#### OAK MTN. STATE PARK-BELCHER ADDITION PHASE 2

~277 acres

Shelby County T19S R01W Chelsea USGS Quadrangle

This map is for general overview information purposes only and, accordingly, should not be utilized or otherwise relied upon for any purpose. The Alabama Department of Conservation and Natural Resources and its affiliates assume no responsibility for any inaccuracies as to boundary lines, parcel ownership or other information contained within or depicted on the map.

Jo.Lewis 7/20/2022



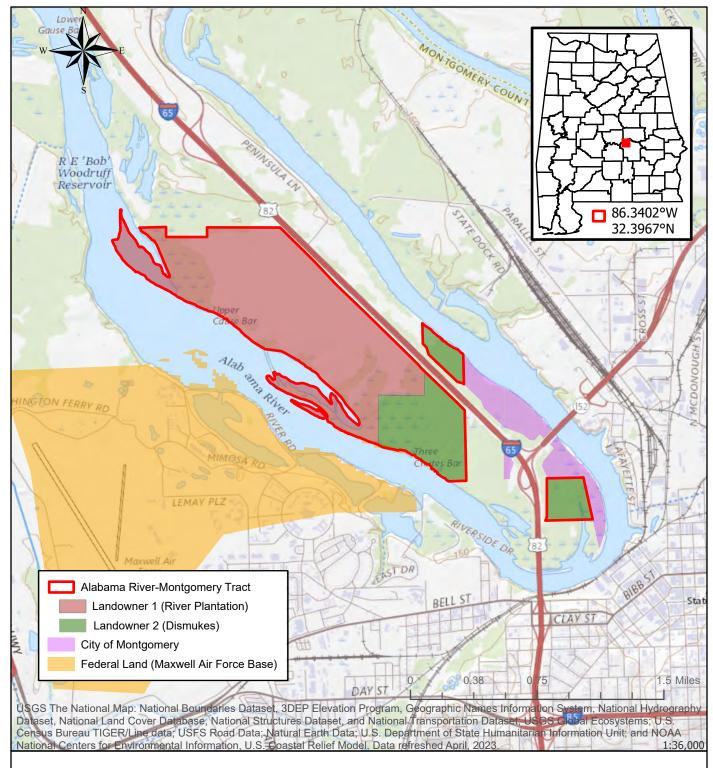
# WEST FOWL RIVER TRACT

~525 acres

Mobile County T08S R02W Coden and Heron Bay USGS Quadrangle

This map is for general overview information purposes only and, accordingly, should not be utilized or otherwise relied upon for any purpose. The Alabama Department of Conservation and Natural Resources and its affiliates assume no responsibility for any inaccuracies as to boundary lines, parcel ownership or other information contained within or depicted on the map.

Jo.Lewis 4/24/2023



# **ALABAMA RIVER-MONTGOMERY TRACT**

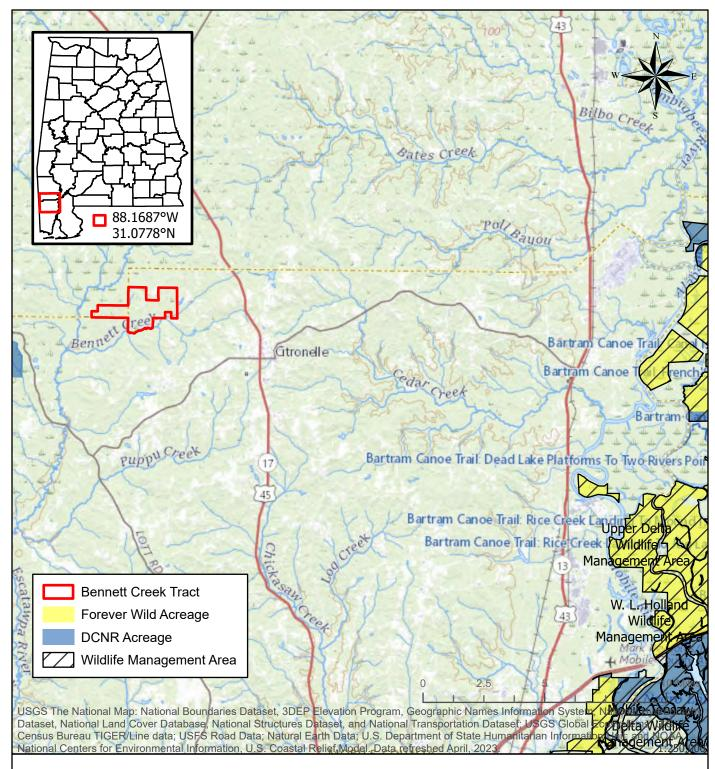
~797 acres

Montgomery County T16N R17E and T17N R17E

Montgomery North USGS Quadrangle

This map is for general overview information purposes only and, accordingly, should not be utilized or otherwise relied upon for any purpose. The Alabama Department of Conservation and Natural Resources and its affiliates assume no responsibility for any inaccuracies as to boundary lines, parcel ownership or other information contained within or depicted on the map.

Jo.Lewis 4/21/2023

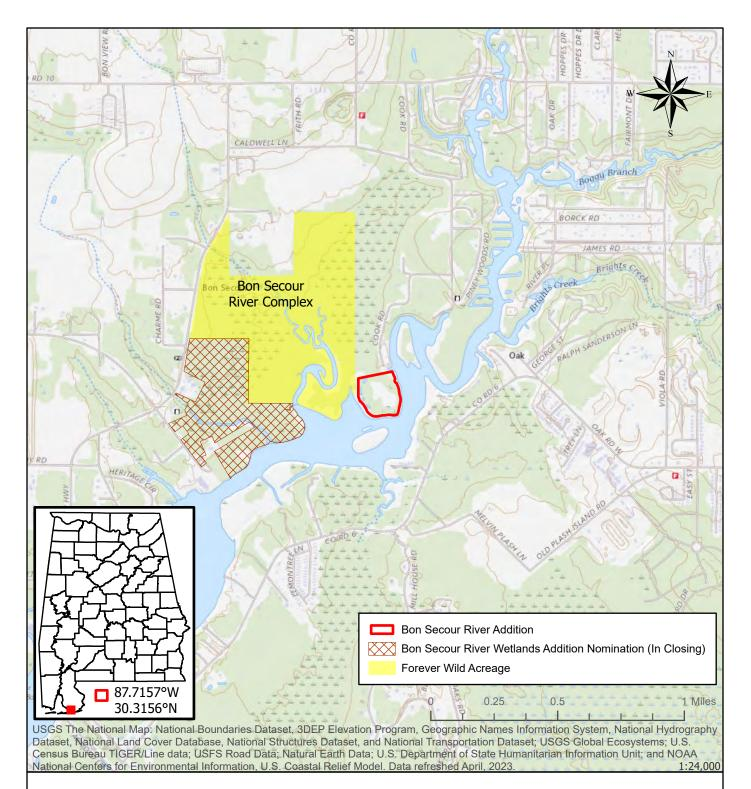


## **BENNETT CREEK TRACT**

~2,174 acres

Mobile & Washington Counties T02N R03W
Deer Park & Citronelle West USGS Quadrangles

This map is for general overview information purposes only and, accordingly, should not be utilized or otherwise relied upon for any purpose. The Alabama Department of Conservation and Natural Resources and its affiliates assume no responsibility for any inaccuracies as to boundary lines, parcel ownership or other information contained within or depicted on the map.



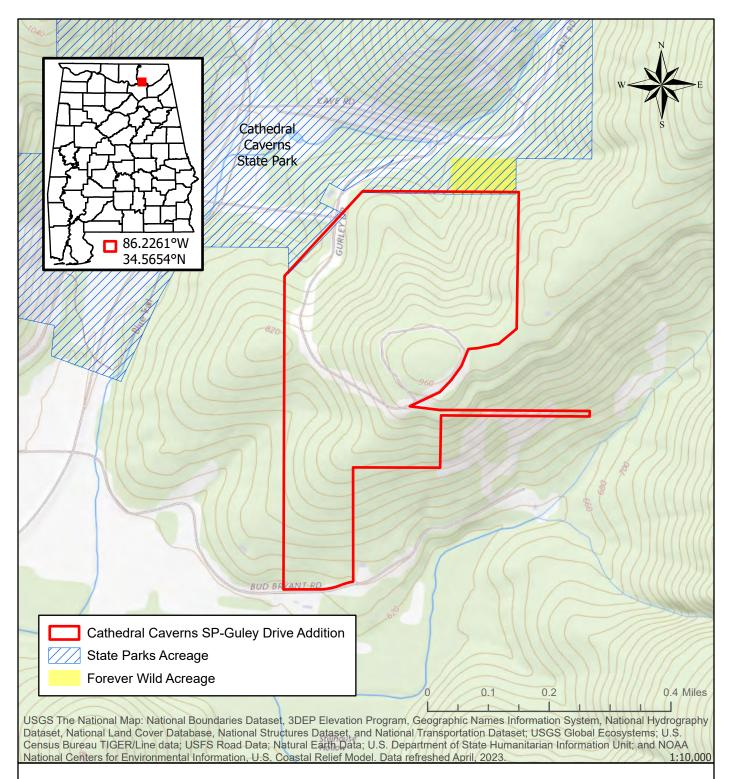
#### **BON SECOUR RIVER-COOK ROAD ADDITION**

~19 acres

Baldwin County T08S R04E Gulf Shores USGS Quadrangle

This map is for general overview information purposes only and, accordingly, should not be utilized or otherwise relied upon for any purpose. The Alabama Department of Conservation and Natural Resources and its affiliates assume no responsibility for any inaccuracies as to boundary lines, parcel ownership or other information contained within or depicted on the map.

Jo.Lewis 7/24/2023



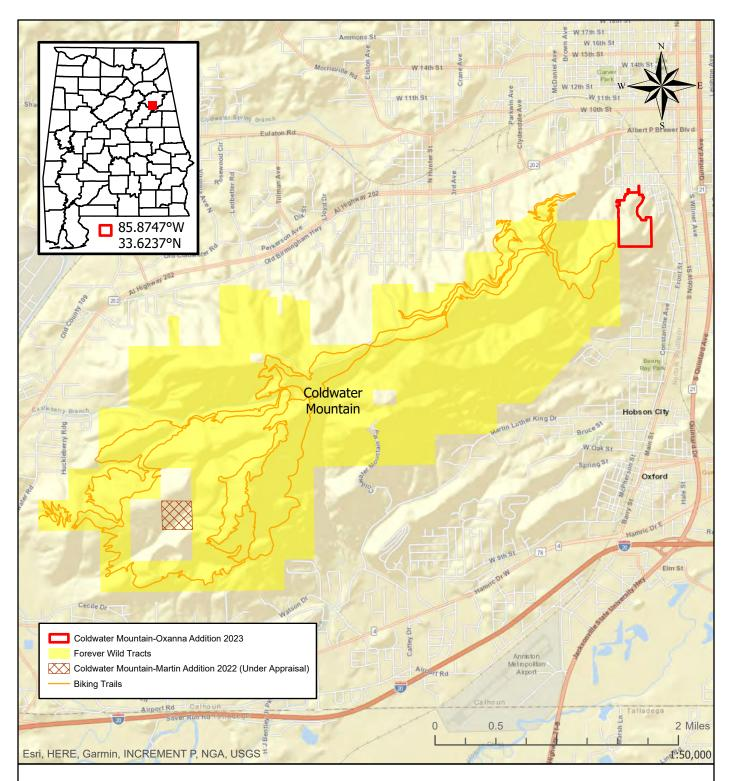
## CATHEDRAL CAVERNS SP-GURLEY DRIVE ADDITION

~109 acres

Marshall County T05S R04E Swearengin USGS Quadrangle

This map is for general overview information purposes only and, accordingly, should not be utilized or otherwise relied upon for any purpose. The Alabama Department of Conservation and Natural Resources and its affiliates assume no responsibility for any inaccuracies as to boundary lines, parcel ownership or other information contained within or depicted on the map.

Jo.Lewis 7/17/2023



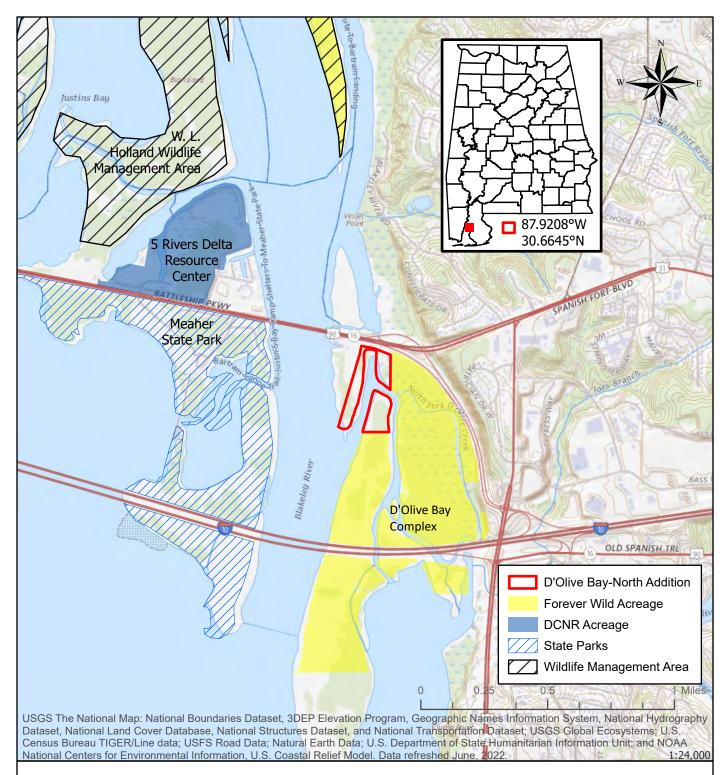
## **COLDWATER MOUNTAIN-OXANNA ADDITION 2023**

~62 acres

Calhoun County T16S R08E Anniston USGS Quadrangle

This map is for general overview information purposes only and, accordingly, should not be utilized or otherwise relied upon for any purpose. The Alabama Department of Conservation and Natural Resources and its affiliates assume no responsibility for any inaccuracies as to boundary lines, parcel ownership or other information contained within or depicted on the map.

Jo.Lewis 4/13/2023

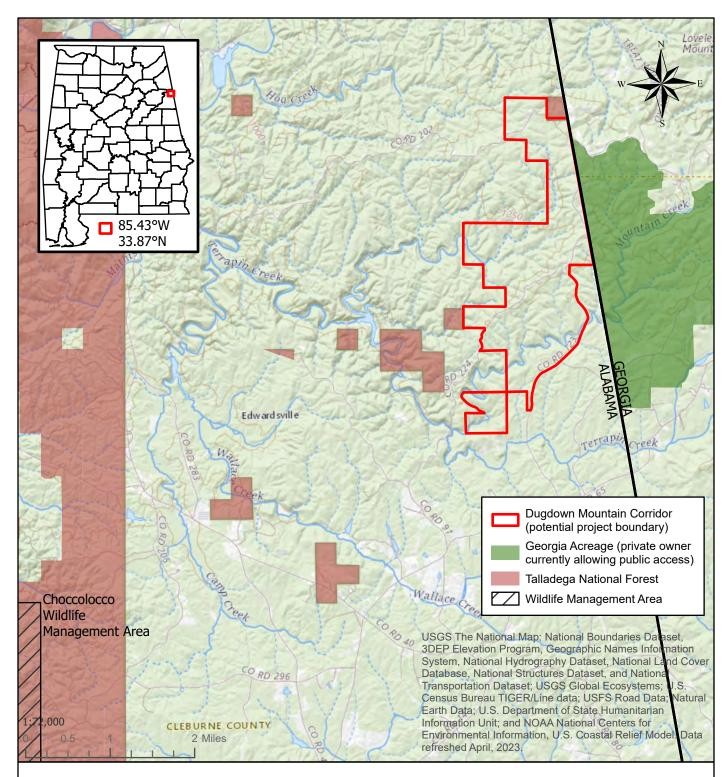


#### **D'OLIVE BAY-NORTH ADDITION**

~23 acres

Baldwin County T04S R02E Bridgehead USGS Quadrangle

This map is for general overview information purposes only and, accordingly, should not be utilized or otherwise relied upon for any purpose. The Alabama Department of Conservation and Natural Resources and its affiliates assume no responsibility for any inaccuracies as to boundary lines, parcel ownership or other information contained within or depicted on the map.

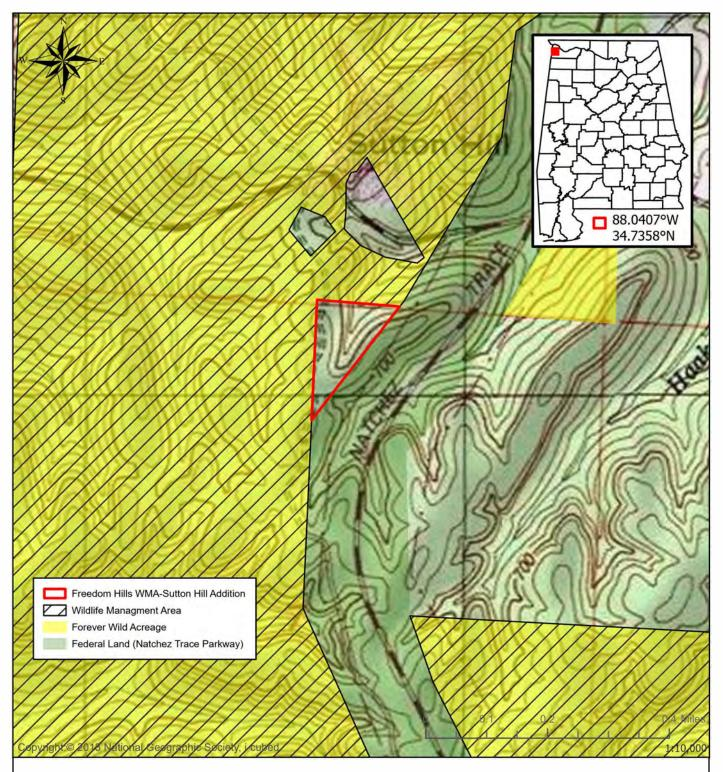


#### **DUGDOWN MOUNTAIN CORRIDOR**

~1,984 acres

Cleburne County T13S R12E Borden Springs and Oak Level USGS Quadrangles

This map is for general overview information purposes only and, accordingly, should not be utilized or otherwise relied upon for any purpose. The Alabama Department of Conservation and Natural Resources and its affiliates assume no responsibility for any inaccuracies as to boundary lines, parcel ownership or other information contained within or depicted on the map.



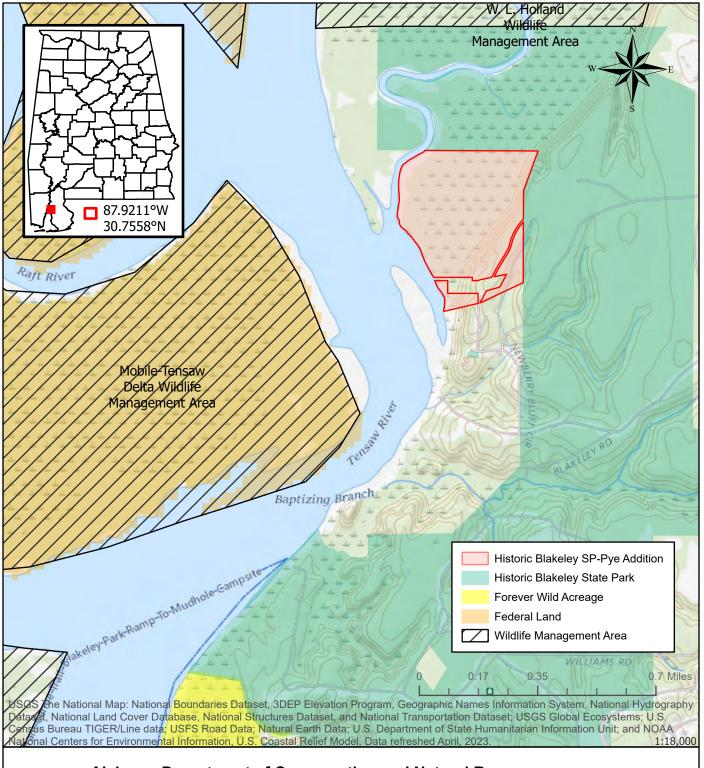
#### FREEDOM HILLS WMA-SUTTON HILL ADDITION

~17 acres

Colbert County T04S R14W Bishop USGS Quadrangle

This map is for general overview information purposes only and, accordingly, should not be utilized or otherwise relied upon for any purpose. The Alabama Department of Conservation and Natural Resources and its affiliates assume no responsibility for any inaccuracies as to boundary lines, parcel ownership or other information contained within or depicted on the map.

Ashley.Peter21/2023



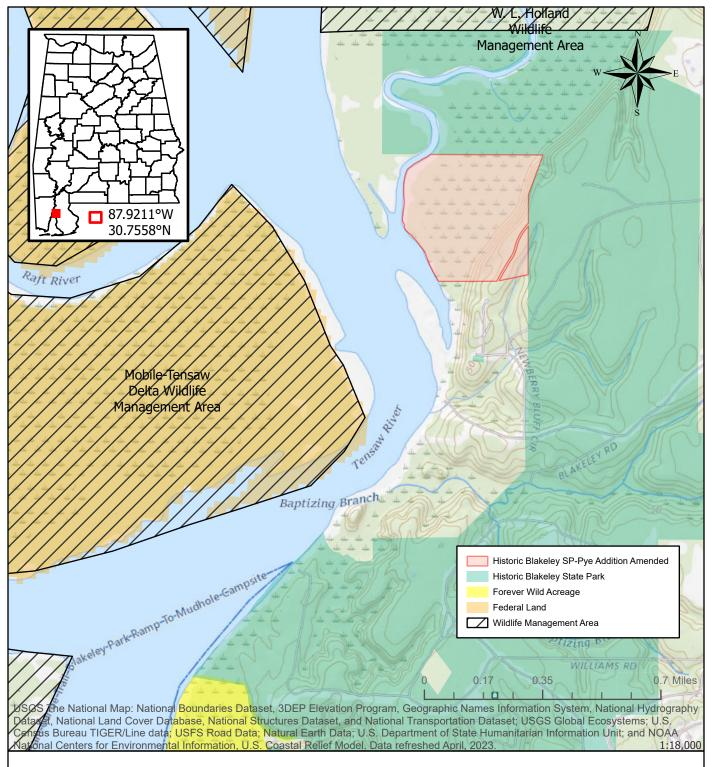
# HISTORIC BLAKELEY SP-PYE ADDITION

~85 acres

Baldwin County T03S R02E
Bridgehead and Hurricane USGS Quadrangle

This map is for general overview information purposes only and, accordingly, should not be utilized or otherwise relied upon for any purpose. The Alabama Department of Conservation and Natural Resources and its affiliates assume no responsibility for any inaccuracies as to boundary lines, parcel ownership or other information contained within or depicted on the map.

Jo.Lewis 7/14/2023



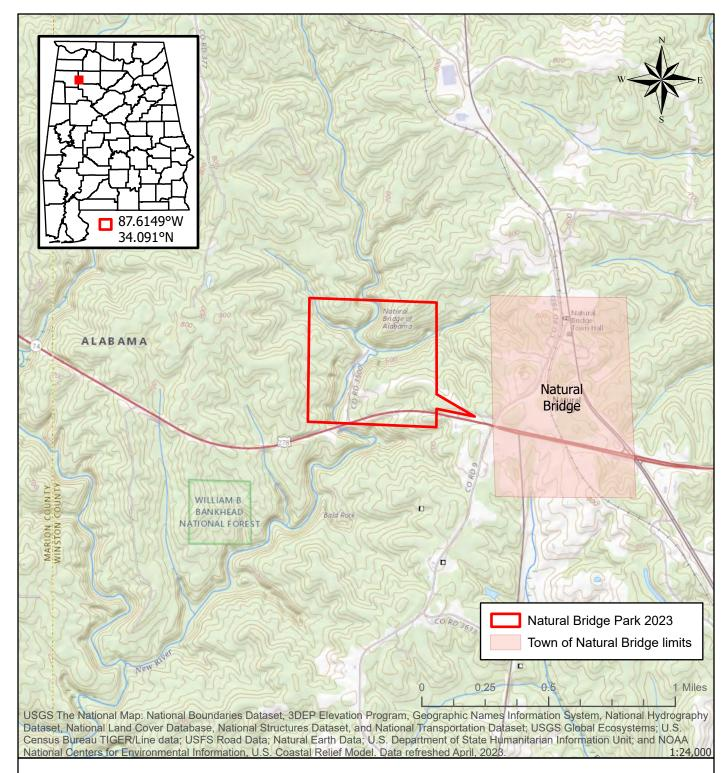
#### HISTORIC BLAKELEY SP-PYE ADDITION

~81.5 acres

Baldwin County T03S R02E
Bridgehead and Hurricane USGS Quadrangle

This map is for general overview information purposes only and, accordingly, should not be utilized or otherwise relied upon for any purpose. The Alabama Department of Conservation and Natural Resources and its affiliates assume no responsibility for any inaccuracies as to boundary lines, parcel ownership or other information contained within or depicted on the map.

Jo.Lewis 8/1/2023



#### **NATURAL BRIDGE PARK 2023**

~149 acres

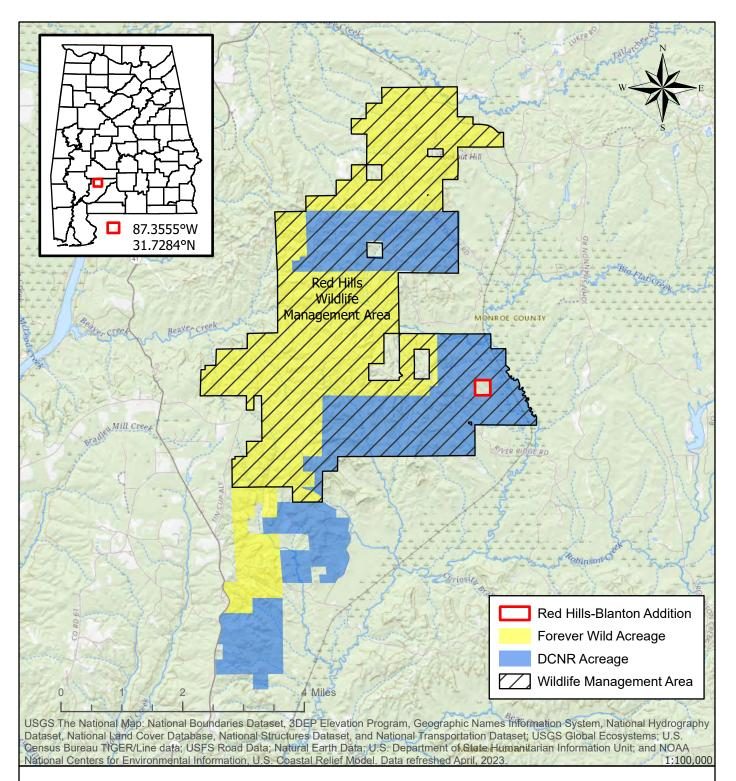
Winston County

T11S R10E

Lynn USGS Quadrangle

This map is for general overview information purposes only and, accordingly, should not be utilized or otherwise relied upon for any purpose. The Alabama Department of Conservation and Natural Resources and its affiliates assume no responsibility for any inaccuracies as to boundary lines, parcel ownership or other information contained within or depicted on the map.

Jo.Lewis 6/29/2023



## **RED HILLS-BLANTON ADDITION**

~40 acres

Monroe County T09N R07E& T21S R04W Natchez USGS Quadrangle

This map is for general overview information purposes only and, accordingly, should not be utilized or otherwise relied upon for any purpose. The Alabama Department of Conservation and Natural Resources and its affiliates assume no responsibility for any inaccuracies as to boundary lines, parcel ownership or other information contained within or depicted on the map.

Jo.Lewis

7/14/2023