

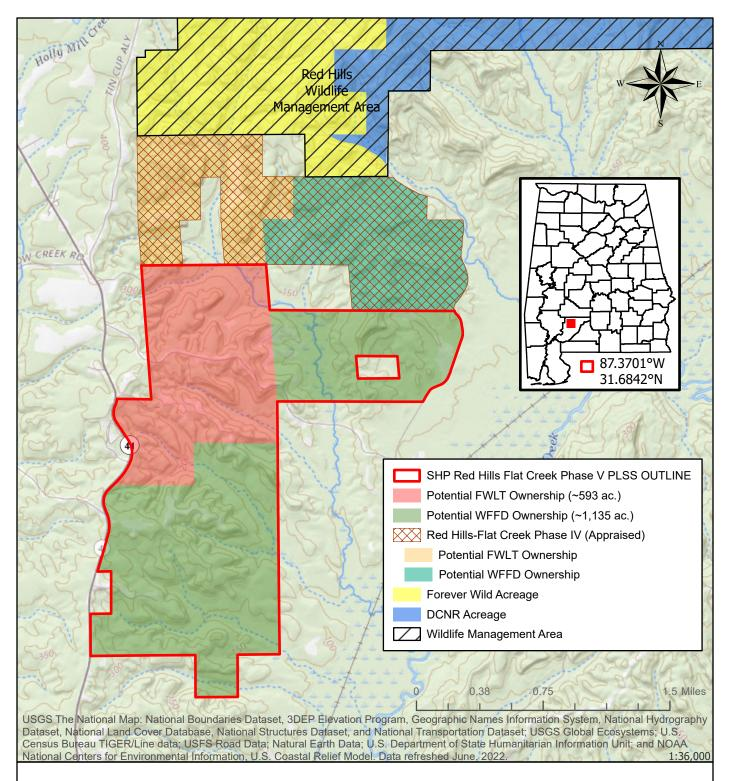
OAK MTN. STATE PARK-BELCHER ADDITION PHASE 2

~277 acres

Shelby County T19S R01W Chelsea USGS Quadrangle

This map is for general overview information purposes only and, accordingly, should not be utilized or otherwise relied upon for any purpose. The Alabama Department of Conservation and Natural Resources and its affiliates assume no responsibility for any inaccuracies as to boundary lines, parcel ownership or other information contained within or depicted on the map.

Jo.Lewis 7/20/2022



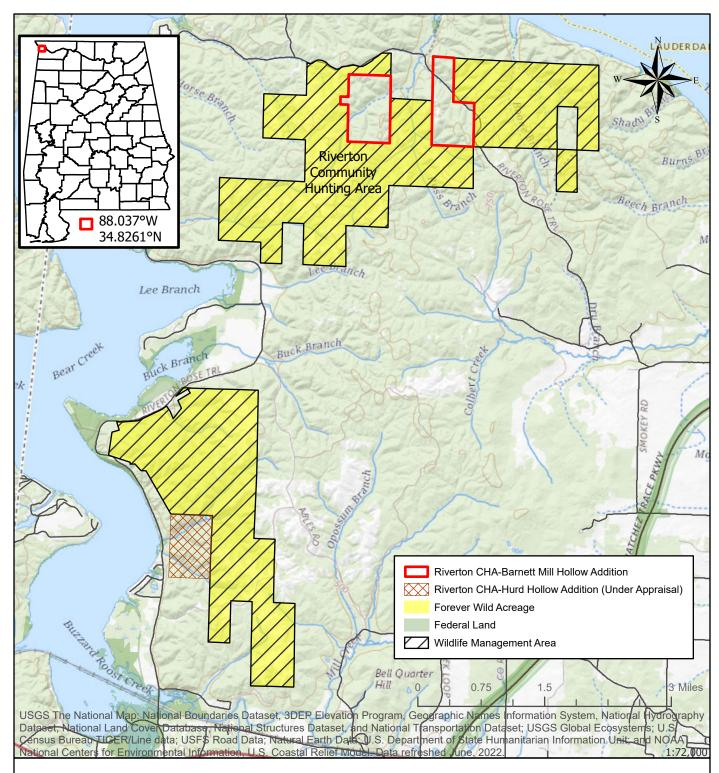
RED HILLS-FLAT CREEK PHASE V

~593 acres of ~1,728 acres

Monroe County T08N R07E & T09N R07E Franklin and Natchez USGS Quadrangle

This map is for general overview information purposes only and, accordingly, should not be utilized or otherwise relied upon for any purpose. The Alabama Department of Conservation and Natural Resources and its affiliates assume no responsibility for any inaccuracies as to boundary lines, parcel ownership or other information contained within or depicted on the map.

Jo.Lewis 10/11/2022



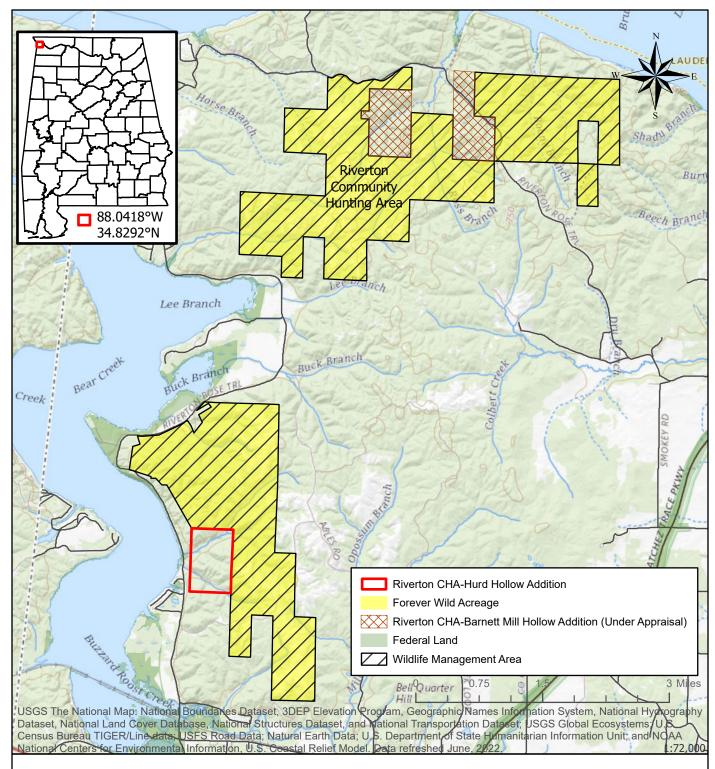
RIVERTON CHA-BARNETT MILL HOLLOW ADDITION

~507 acres

Colbert County T02S R14W Margerum and Waterloo USGS Quadrangles

This map is for general overview information purposes only and, accordingly, should not be utilized or otherwise relied upon for any purpose. The Alabama Department of Conservation and Natural Resources and its affiliates assume no responsibility for any inaccuracies as to boundary lines, parcel ownership or other information contained within or depicted on the map.

Jo.Lewis 10/14/2022



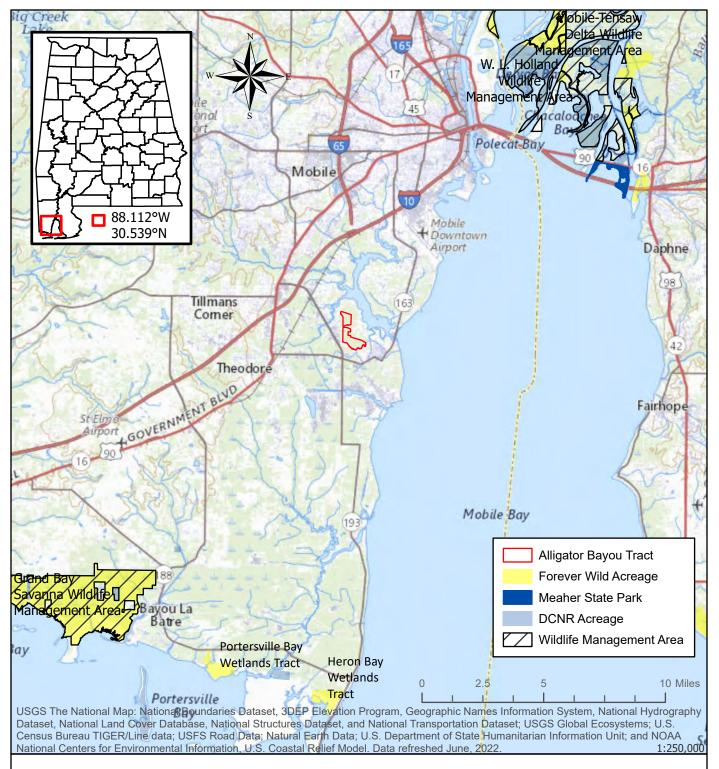
RIVERTON CHA-HURD HOLLOW ADDITION

~235 acres

Colbert County T03S R15W Margerum and Waterloo USGS Quadrangles

This map is for general overview information purposes only and, accordingly, should not be utilized or otherwise relied upon for any purpose. The Alabama Department of Conservation and Natural Resources and its affiliates assume no responsibility for any inaccuracies as to boundary lines, parcel ownership or other information contained within or depicted on the map.

Jo.Lewis 10/14/2022



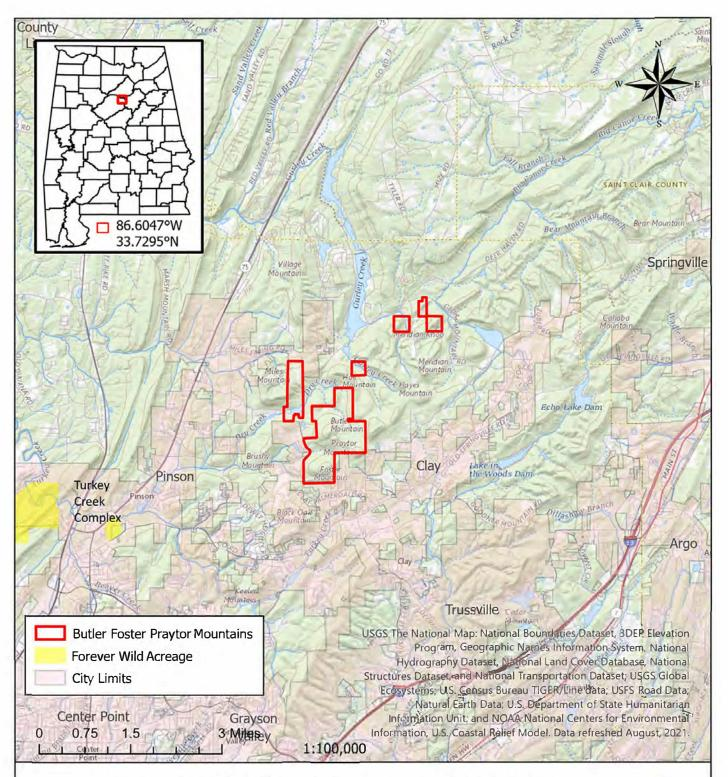
ALLIGATOR BAYOU

~383 acres

Mobile County T05S R01W Hollingers Island USGS Quadrangle

This map is for general overview information purposes only and, accordingly, should not be utilized or otherwise relied upon for any purpose. The Alabama Department of Conservation and Natural Resources and its affiliates assume no responsibility for any inaccuracies as to boundary lines, parcel ownership or other information contained within or depicted on the map.

Jo.Lewis 10/13/2022



BUTLER FOSTER PRAYTOR MOUNTAINS

~939 acres

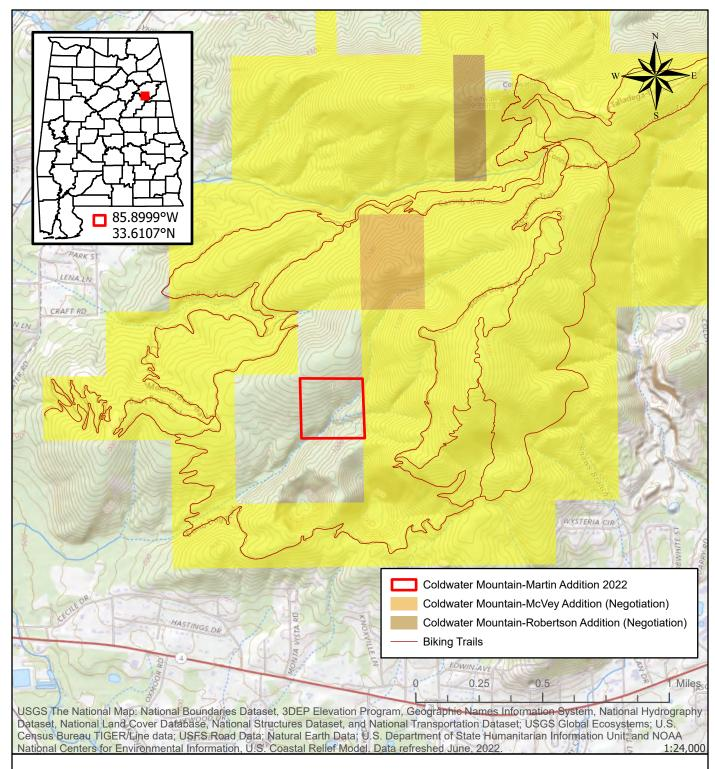
Jefferson County T15SR01W and T15S R01E Argo, Pinson, & Remlap USGS Quadrangle

This map is for general overview information purposes only and, accordingly, should not be utilized or otherwise relied upon for any purpose. The Alabama Department of Conservation and Natural Resources and its affiliates assume no responsibility for any inaccuracies as to boundary lines, parcel ownership or other information contained within or depicted on the map.

10/21/2021

Jo.Lewis



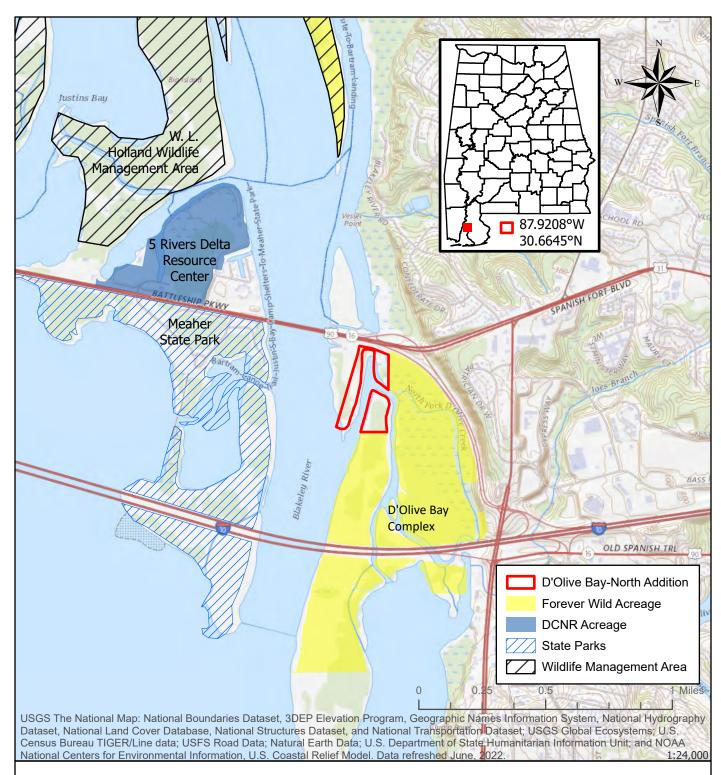


COLDWATER MOUNTAIN-MARTIN ADDITION 2022

~37 acres

Calhoun County T16S R07E Mumford USGS Quadrangle

This map is for general overview information purposes only and, accordingly, should not be utilized or otherwise relied upon for any purpose. The Alabama Department of Conservation and Natural Resources and its affiliates assume no responsibility for any inaccuracies as to boundary lines, parcel ownership or other information contained within or depicted on the map.



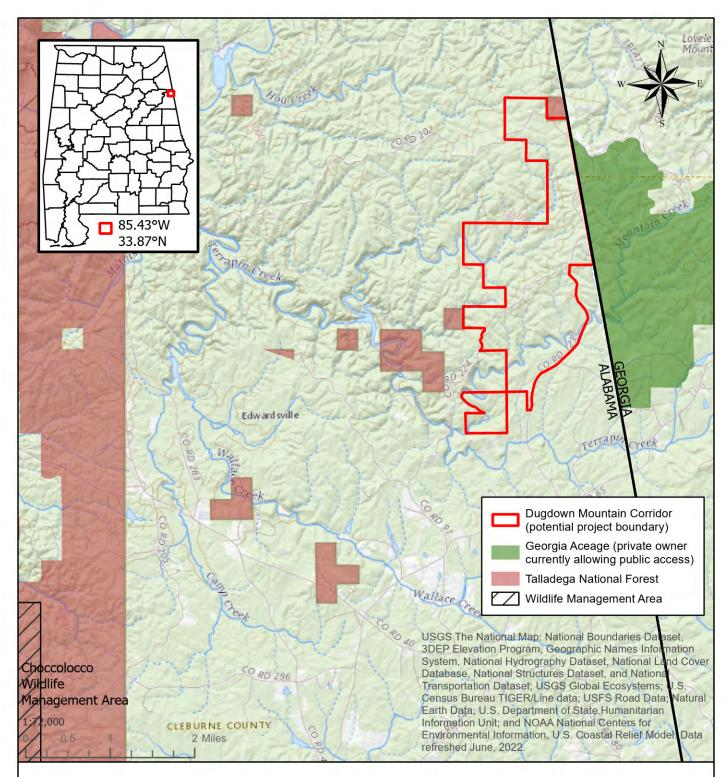
D'OLIVE BAY-NORTH ADDITION

~23 acres

Baldwin County T04S R02E Bridgehead USGS Quadrangle

This map is for general overview information purposes only and, accordingly, should not be utilized or otherwise relied upon for any purpose. The Alabama Department of Conservation and Natural Resources and its affiliates assume no responsibility for any inaccuracies as to boundary lines, parcel ownership or other information contained within or depicted on the map.

Jo.Lewis 10/18/2022



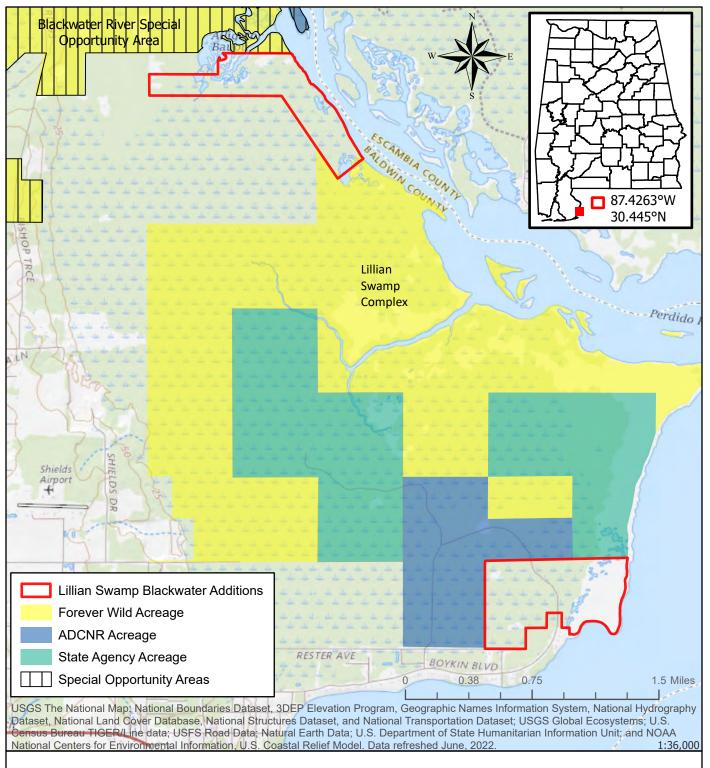
DUGDOWN MOUNTAIN CORRIDOR

~1,984 acres

Cleburne County T13S R12E
Borden Springs and Oak Level USGS Quadrangles

This map is for general overview information purposes only and, accordingly, should not be utilized or otherwise relied upon for any purpose. The Alabama Department of Conservation and Natural Resources and its affiliates assume no responsibility for any inaccuracies as to boundary lines, parcel ownership or other information contained within or depicted on the map.

Jo.Lewis 7/25/2022



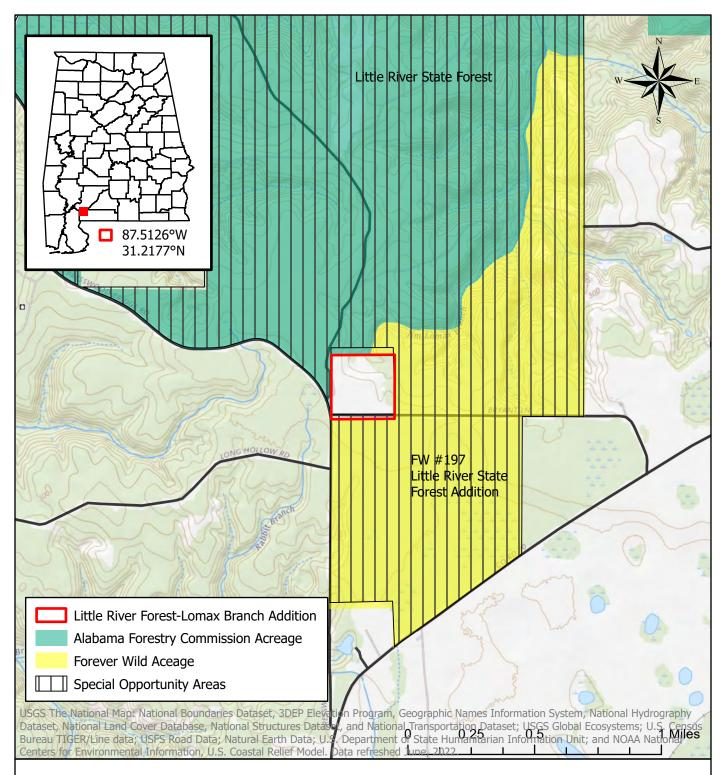
LILLIAN SWAMP BLACKWATER ADDITIONS

~376 acres

Baldwin County T07S R06E Lillian USGS Quadrangle

This map is for general overview information purposes only and, accordingly, should not be utilized or otherwise relied upon for any purpose. The Alabama Department of Conservation and Natural Resources and its affiliates assume no responsibility for any inaccuracies as to boundary lines, parcel ownership or other information contained within or depicted on the map.

Jo.Lewis 10/18/2022



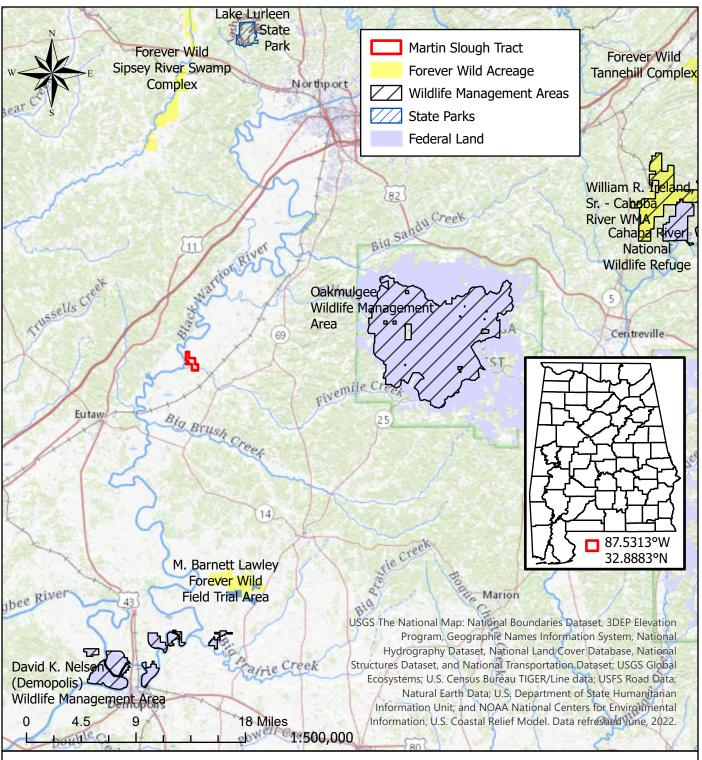
LITTLE RIVER FOREST-LOMAX BRANCH ADDITION

~39 acres

Escambia County T03N R06E McCullough USGS Quadrangle

This map is for general overview information purposes only and, accordingly, should not be utilized or otherwise relied upon for any purpose. The Alabama Department of Conservation and Natural Resources and its affiliates assume no responsibility for any inaccuracies as to boundary lines, parcel ownership or other information contained within or depicted on the map.

Jo.Lewis 9/21/2022



Alabama Department of Conservation and Natural Resources Forever Wild Nomination MARTIN SLOUGH TRACT

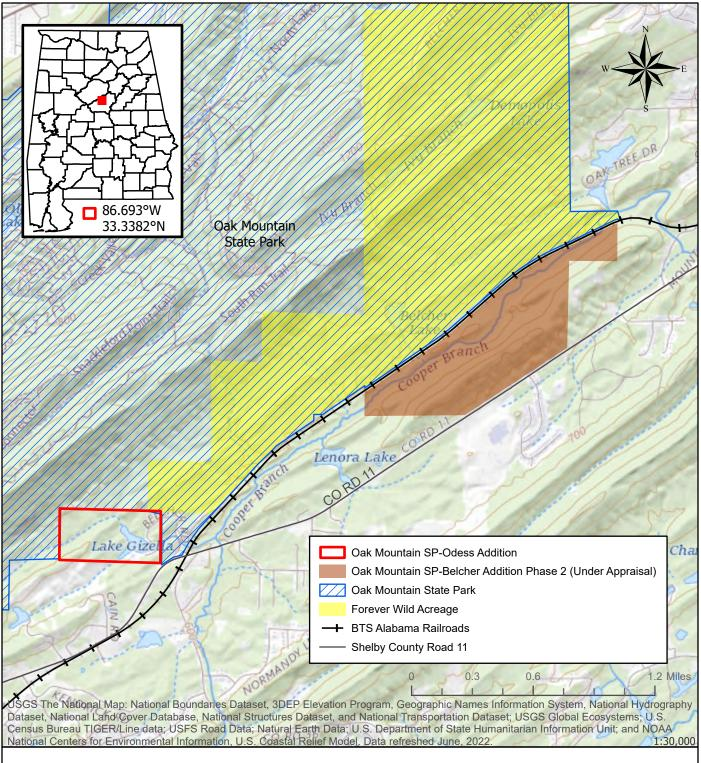
~429 acres

Hale County T22N R03E Knoxville and Moundville West USGS Quadrangles

This map is for general overview information purposes only and, accordingly, should not be utilized or otherwise relied upon for any purpose. The Alabama Department of Conservation and Natural Resources and its affiliates assume no responsibility for any inaccuracies as to boundary lines, parcel ownership or other information contained within or depicted on the map.

10/14/2022

Jo.Lewis



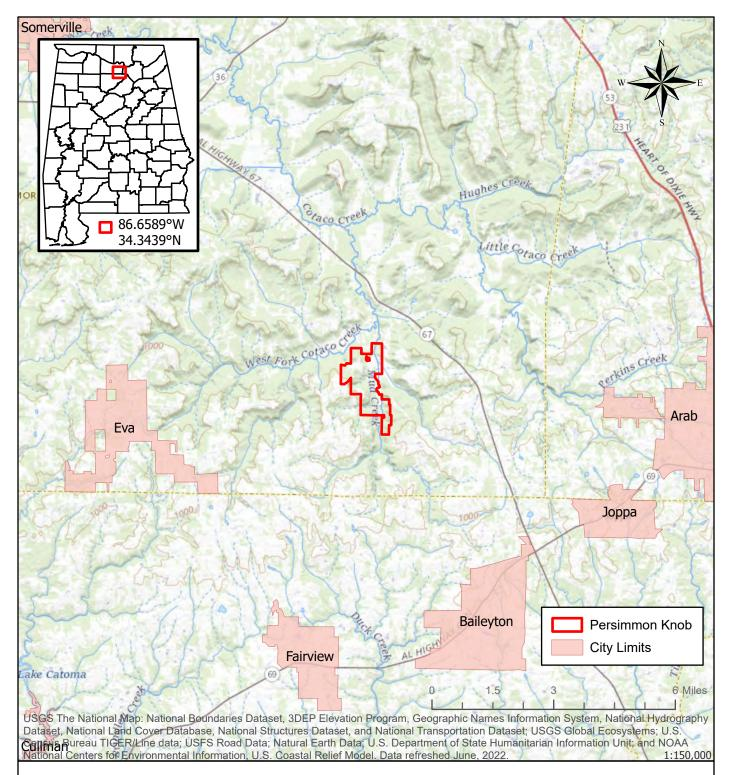
OAK MTN. STATE PARK-ODESS ADDITION

~81 acres

Shelby County T20S R02W Chelsea USGS Quadrangle

This map is for general overview information purposes only and, accordingly, should not be utilized or otherwise relied upon for any purpose. The Alabama Department of Conservation and Natural Resources and its affiliates assume no responsibility for any inaccuracies as to boundary lines, parcel ownership or other information contained within or depicted on the map.

Jo.Lewis 9/21/2022



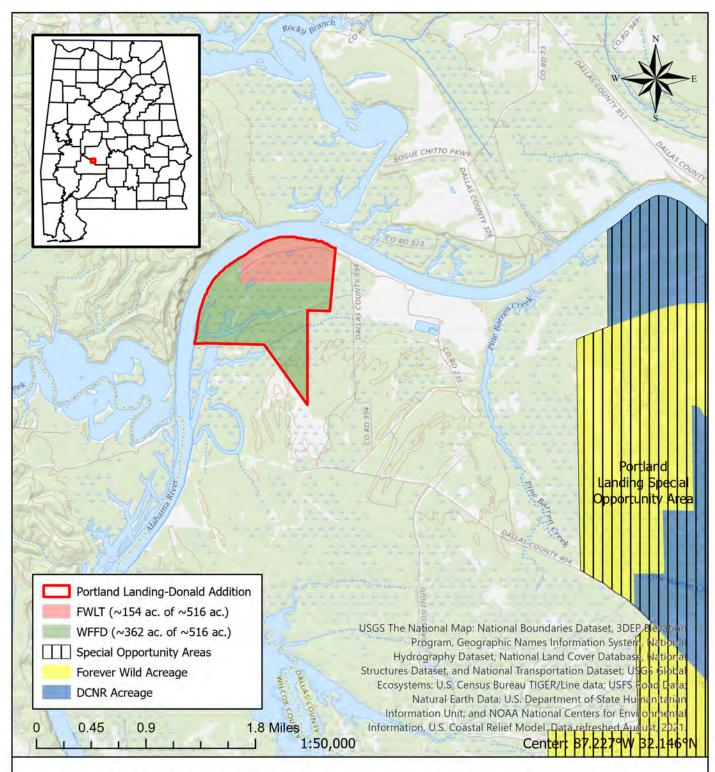
PERSIMMON KNOB

~854 acres

Morgan County T08S R10W Lawrence Cove USGS Quadrangle

This map is for general overview information purposes only and, accordingly, should not be utilized or otherwise relied upon for any purpose. The Alabama Department of Conservation and Natural Resources and its affiliates assume no responsibility for any inaccuracies as to boundary lines, parcel ownership or other information contained within or depicted on the map.

Jo.Lewis 10/18/2022



PORTLAND LANDING SOA-DONALD ADDITION

~154 ac. of ~516 acres

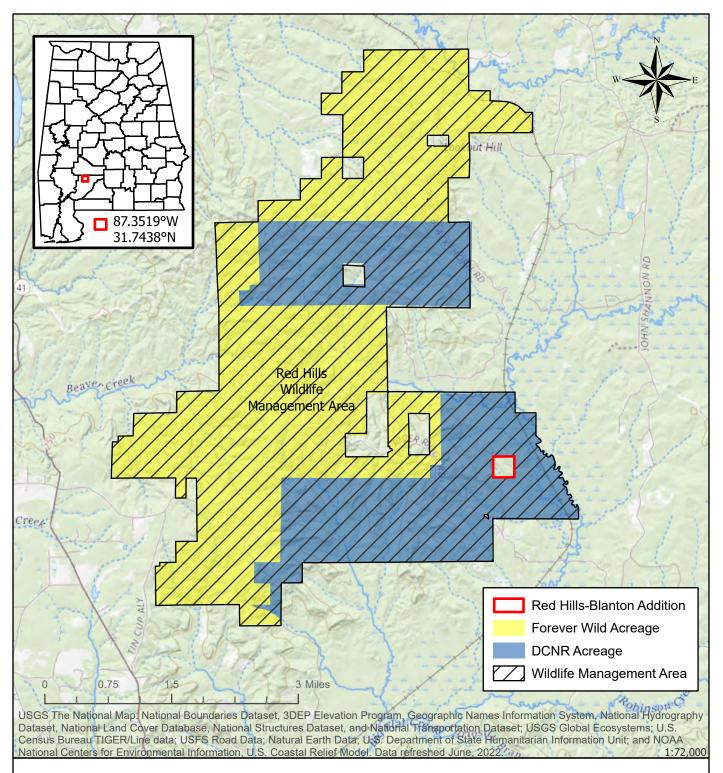
Dallas County

T14N R08E

Tasso USGS Quadrangle

This map is for general overview information purposes only and, accordingly, should not be utilized or otherwise relied upon for any purpose. The Alabama Department of Conservation and Natural Resources and its affiliates assume no responsibility for any inaccuracies as to boundary lines, parcel ownership or other information contained within or depicted on the map.

Jo.Lewis



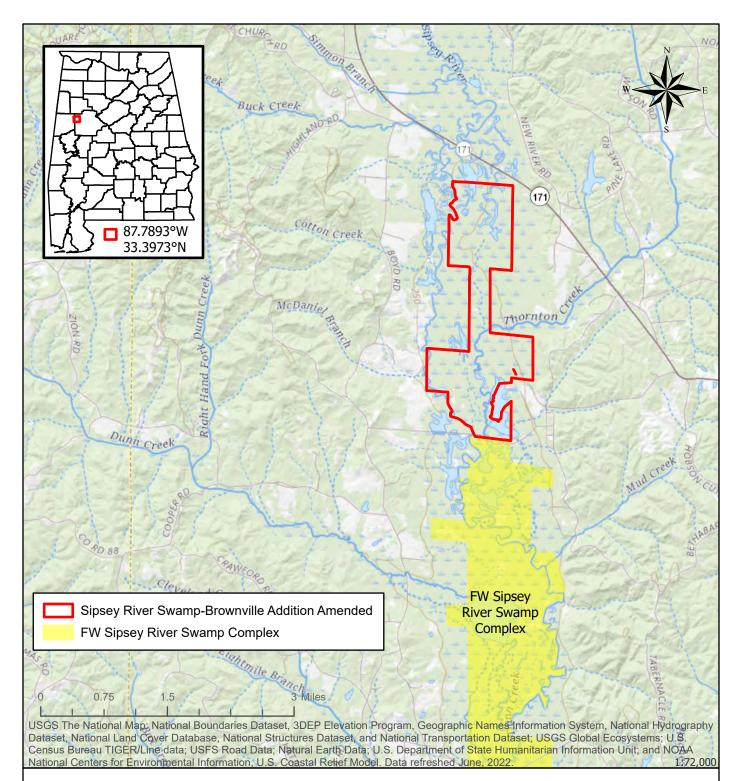
RED HILLS-BLANTON ADDITION

~40 acres

Monroe County T09N R07E& T21S R04W Natchez USGS Quadrangle

This map is for general overview information purposes only and, accordingly, should not be utilized or otherwise relied upon for any purpose. The Alabama Department of Conservation and Natural Resources and its affiliates assume no responsibility for any inaccuracies as to boundary lines, parcel ownership or other information contained within or depicted on the map.

Jo.Lewis 9/21/2022



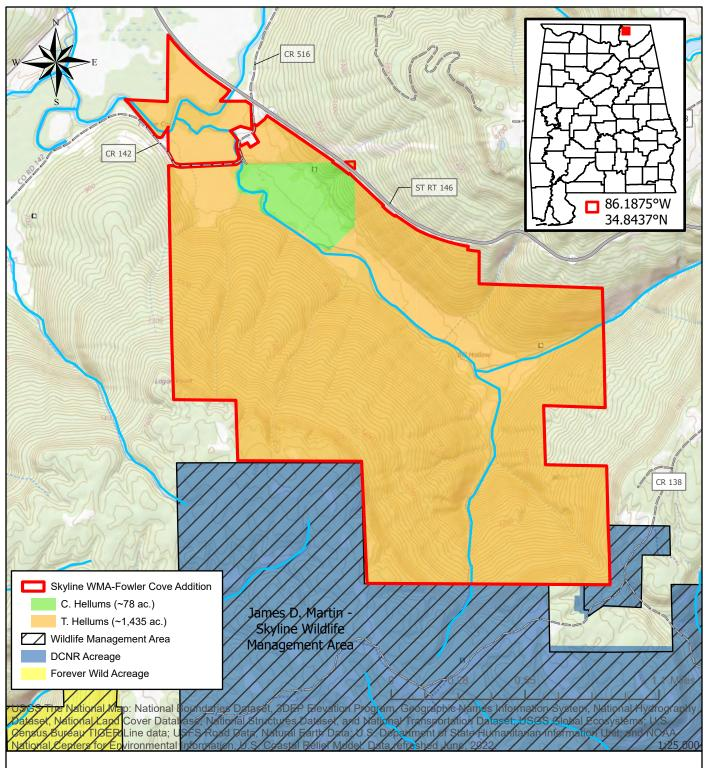
SIPSEY RIVER SWAMP-BROWNVILLE ADDITION AMENDED

~1,212 acres

Tuscaloosa County T19S R12W Brownville USGS Quadrangle

This map is for general overview information purposes only and, accordingly, should not be utilized or otherwise relied upon for any purpose. The Alabama Department of Conservation and Natural Resources and its affiliates assume no responsibility for any inaccuracies as to boundary lines, parcel ownership or other information contained within or depicted on the map.

Jo.Lewis 10/18/2022



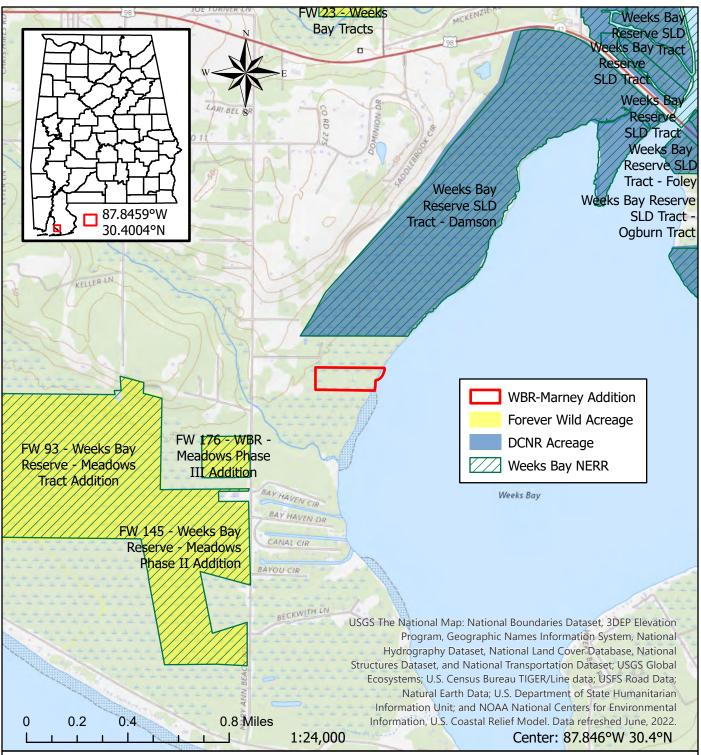
SKYLINE WMA-FOWLER COVE ADDITION

~1,513 acres

Jackson County T02S R04E Princeton USGS Quadrangle

This map is for general overview information purposes only and, accordingly, should not be utilized or otherwise relied upon for any purpose. The Alabama Department of Conservation and Natural Resources and its affiliates assume no responsibility for any inaccuracies as to boundary lines, parcel ownership or other information contained within or depicted on the map.

Michael.Ride/19/2022



WEEKS BAY RESERVE-MARNEY ADDITION

~14 acres

Baldwin County T07S R02E Magnolia Springs USGS Quadrangle

This map is for general overview information purposes only and, accordingly, should not be utilized or otherwise relied upon for any purpose. The Alabama Department of Conservation and Natural Resources and its affiliates assume no responsibility for any inaccuracies as to boundary lines, parcel ownership or other information contained within or depicted on the map.

10/14/2022

Jo.Lewis

