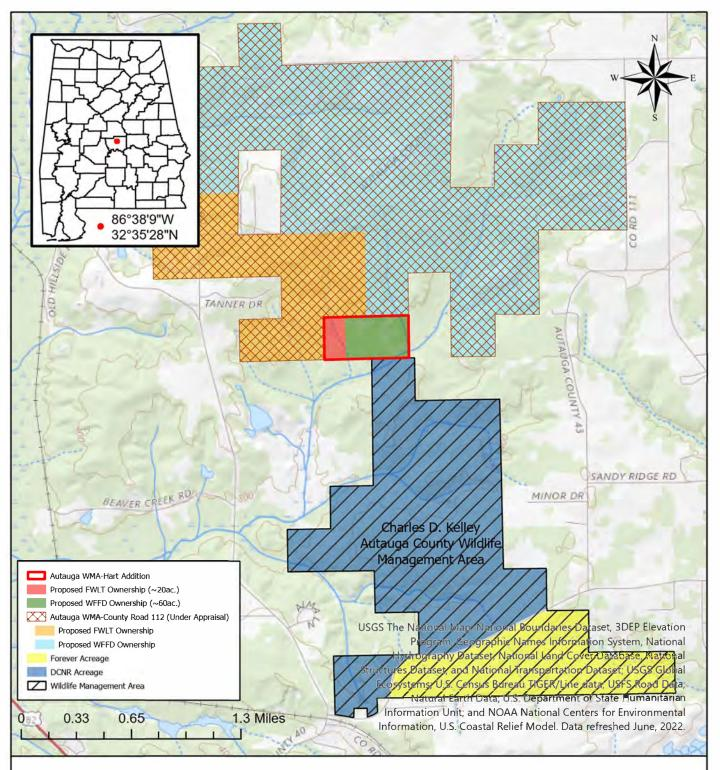


AUTAUGA WMA-COUNTY ROAD 112 ADDITION

~2,239 acres

Autauga County T19N R14E
Old Kingston and Vida USGS Quadrangles



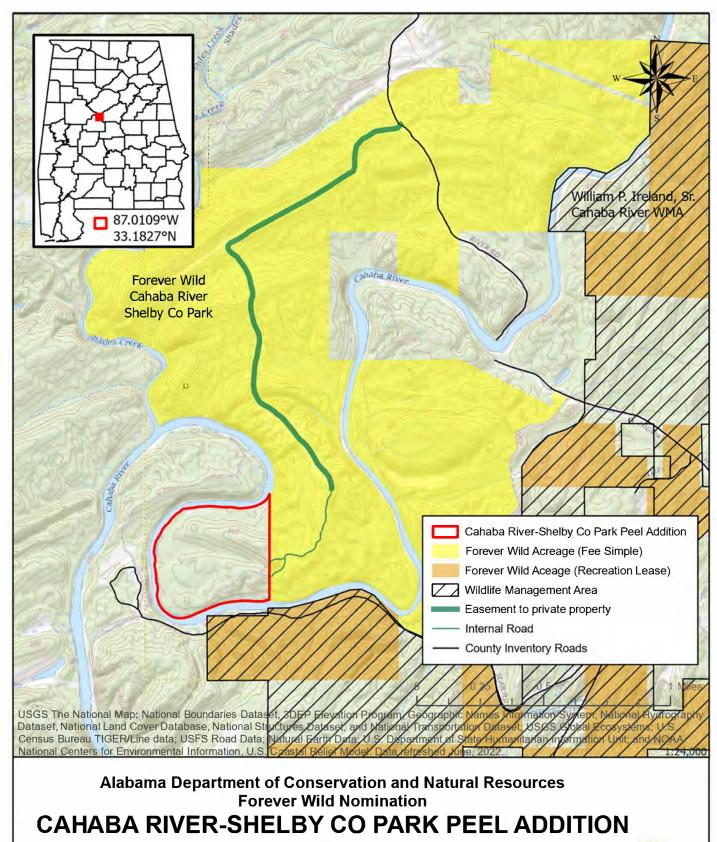


AUTAUGA WMA-HART ADDITION

~80 acres

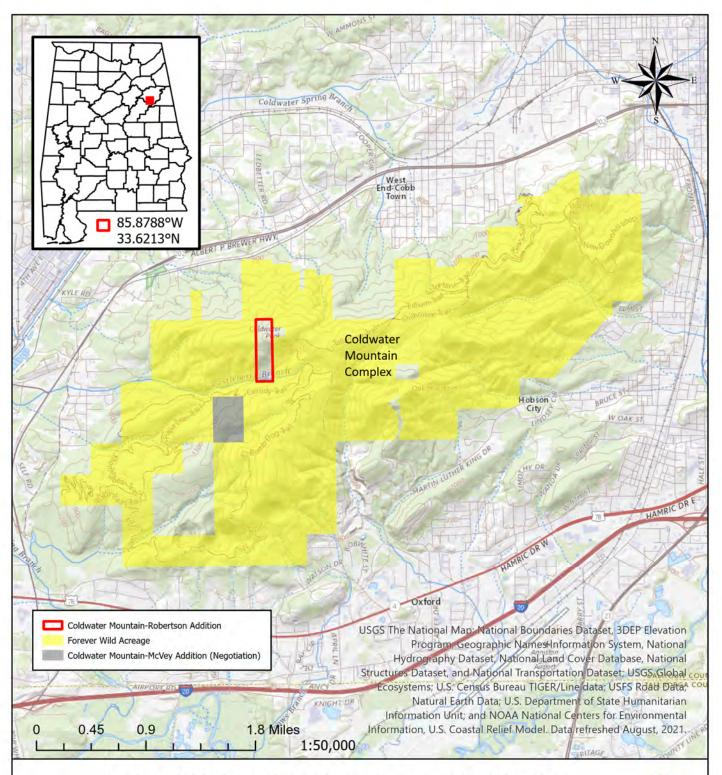
Autauga County T19N R14E Vida USGS Quadrangle





~110 acres

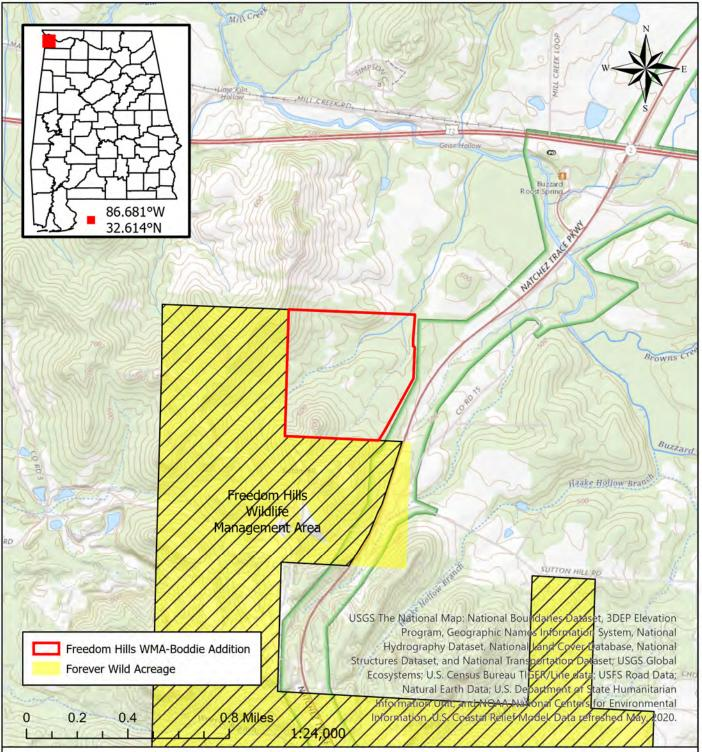
Shelby County T17N R17E Halfmile Shoals USGS Quadrangle



COLDWATER MOUNTAIN-ROBERTSON ADDITION

~43 acres

Calhoun County T16S R07E Eulaton and Munford USGS Quadrangle

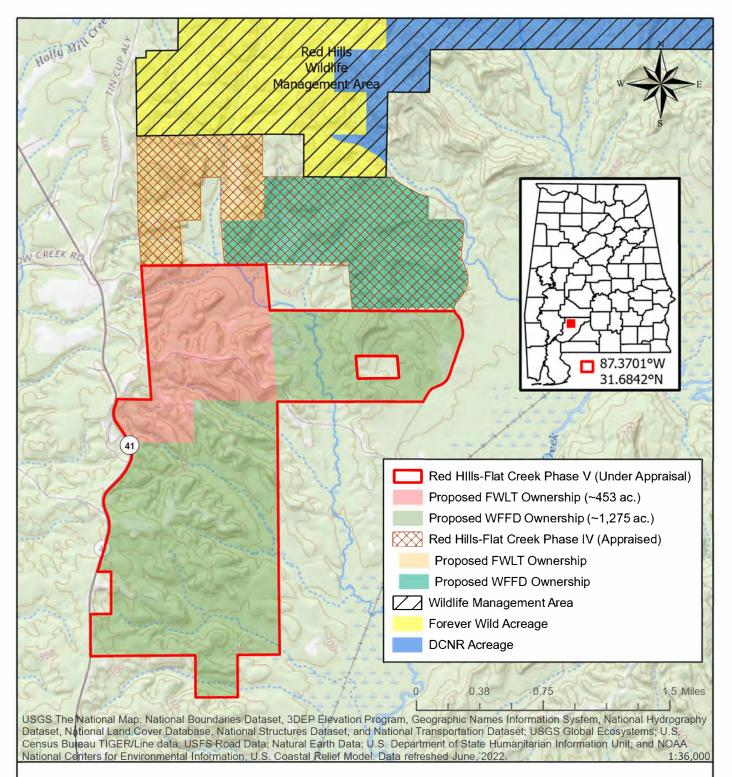


FREEDOM HILLS WMA-BODDIE ADDITION

~149 acres

Colbert County T04S R14W Bishop & Margerum USGS Quadrangle





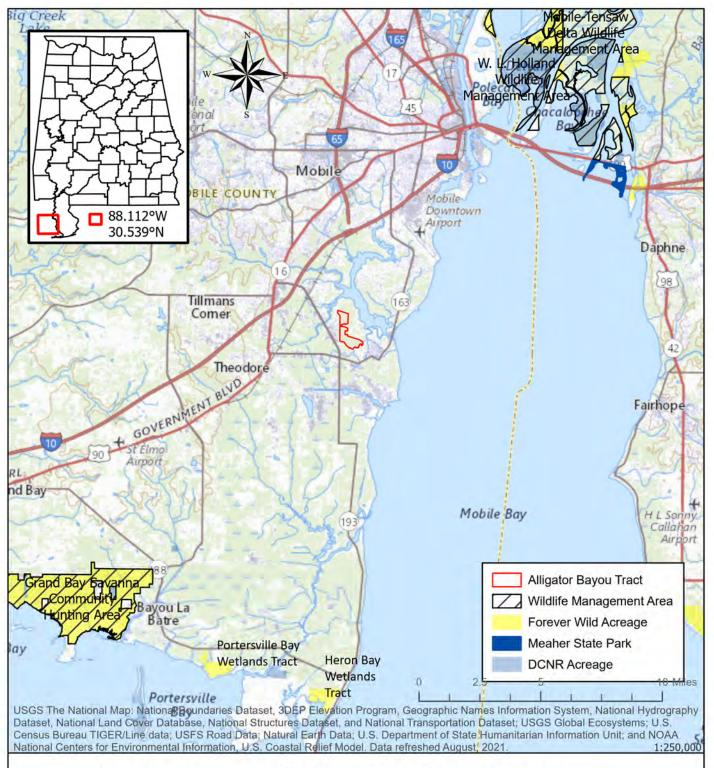
RED HILLS-FLAT CREEK PHASE V

~453 acres of ~1,728 acres

Monroe County T08N R07E & T09N R07E Franklin and Natchez USGS Quadrangle

This map is for general overview information purposes only and, accordingly, should not be utilized or otherwise relied upon for any purpose. The Alabama Department of Conservation and Natural Resources and its affiliates assume no responsibility for any inaccuracies as to boundary lines, parcel ownership or other information contained within or depicted on the map.

Jo.Lewis 7/20/2022



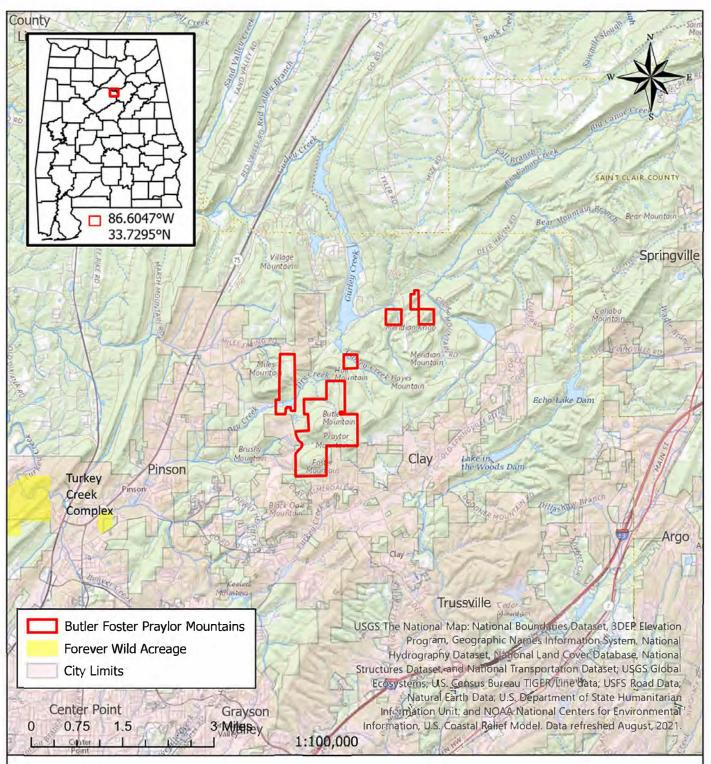
ALLIGATOR BAYOU

~383 acres

Mobile County T05S R01W Hollingers Island USGS Quadrangle

This map is for general overview information purposes only and, accordingly, should not be utilized or otherwise relied upon for any purpose. The Alabama Department of Conservation and Natural Resources and its affiliates assume no responsibility for any inaccuracies as to boundary lines, parcel ownership or other information contained within or depicted on the map.

Jo.Lewis 4/21/2022

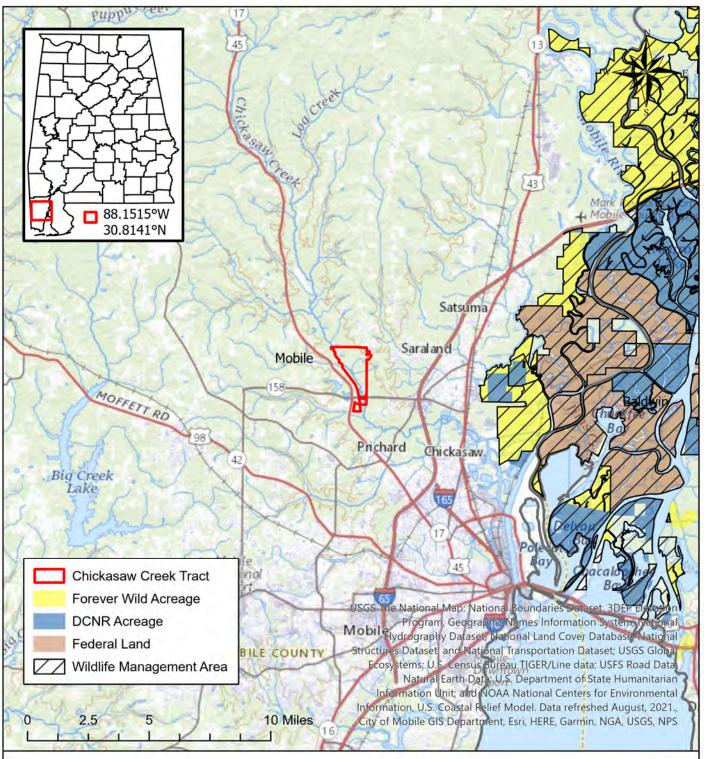


BUTLER FOSTER PRAYTOR MOUNTAINS

~939 acres

Jefferson County T15S R01W and T15S R01E Argo, Pinson, & Remlap USGS Quadrangle





CHICKASAW CREEK TRACT

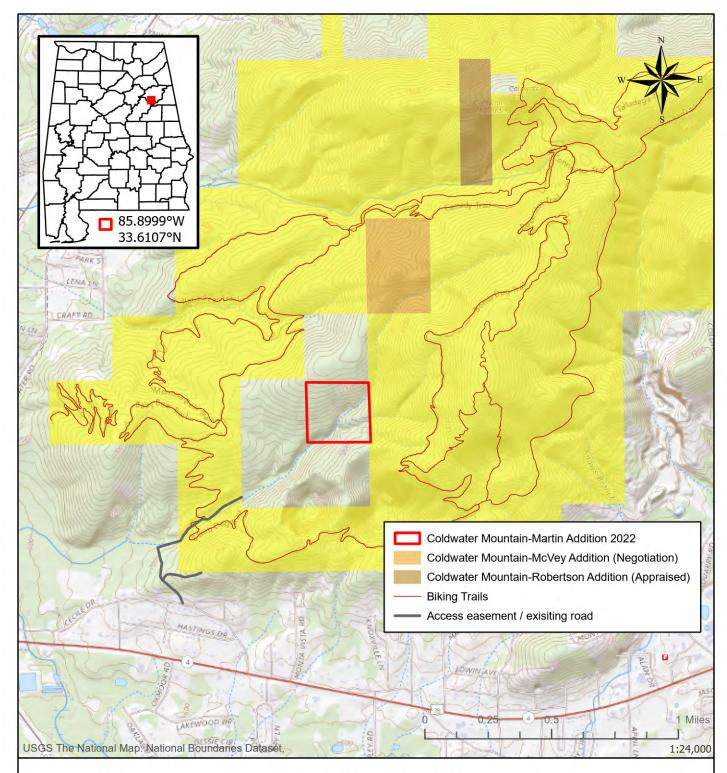
~1.212 acres

Mobile County T02S R02W & T03S R02W Kushla USGS Quadrangle

This map is for general overview information purposes only and, accordingly, should not be utilized or otherwise relied upon for any purpose. The Alabama Department of Conservation and Natural Resources and its affiliates assume no responsibility for any inaccuracies as to boundary lines, parcel ownership or other information contained within or depicted on the map.



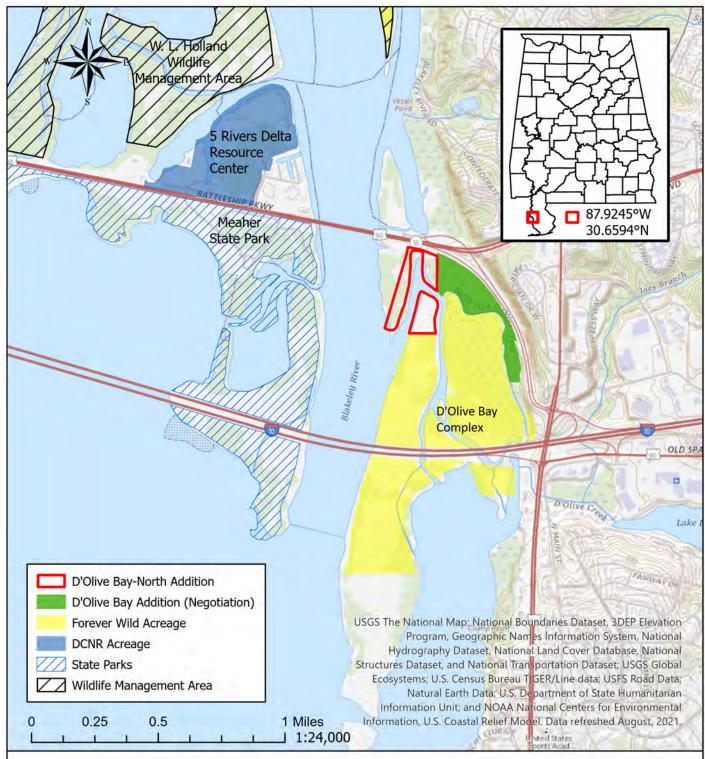
12/30/2021 Jo.Lewis



COLDWATER MOUNTAIN-MARTIN ADDITION 2022

~37 acres

Calhoun County T16S R07E Mumford USGS Quadrangle

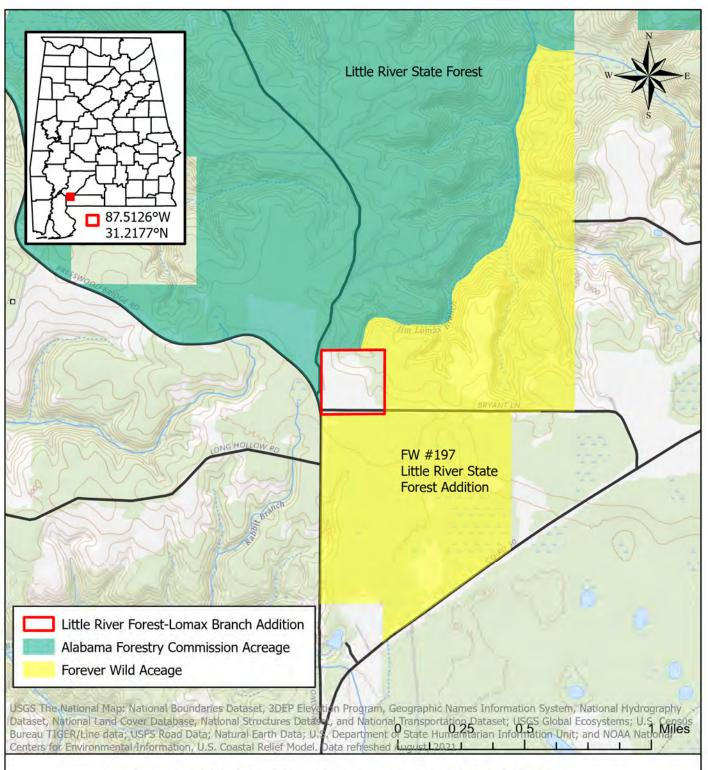


D'OLIVE BAY-NORTH ADDITION

~23 acres

Baldwin County T04S R02E Bridgehead USGS Quadrangle

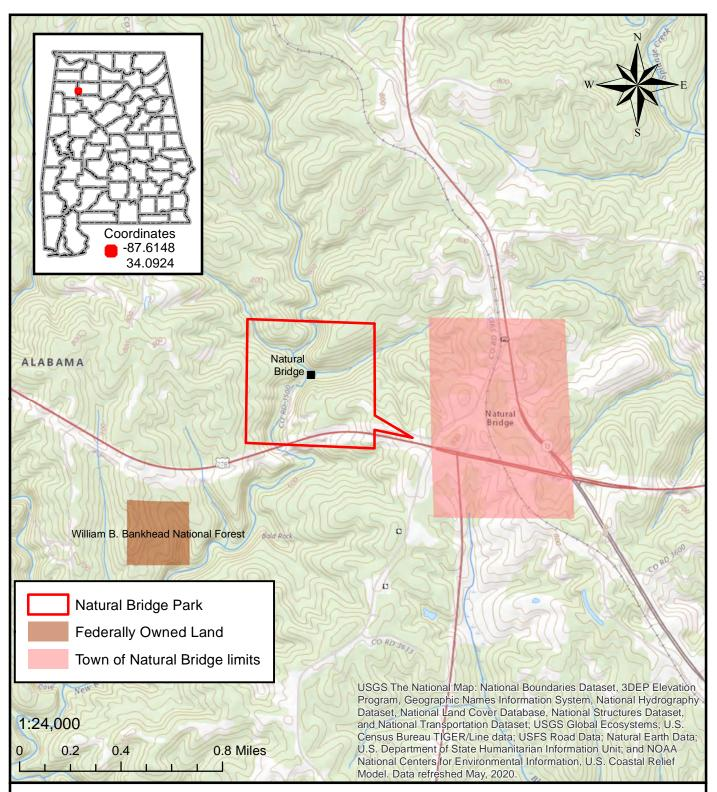




LITTLE RIVER FOREST-LOMAX BRANCH ADDITION

~39 acres

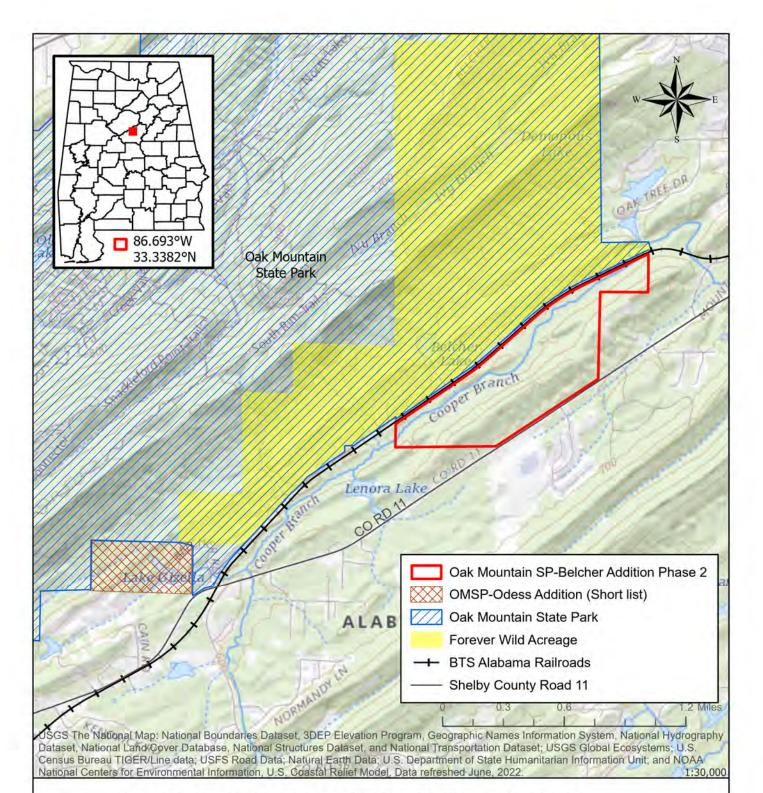
Escambia County T03N R06E McCullough USGS Quadrangle



NATURAL BRIDGE PARK

~ 149 acres

Winston County T11S R10E Lynn USGS Quad WALLSON OF THE PARTY OF THE PAR

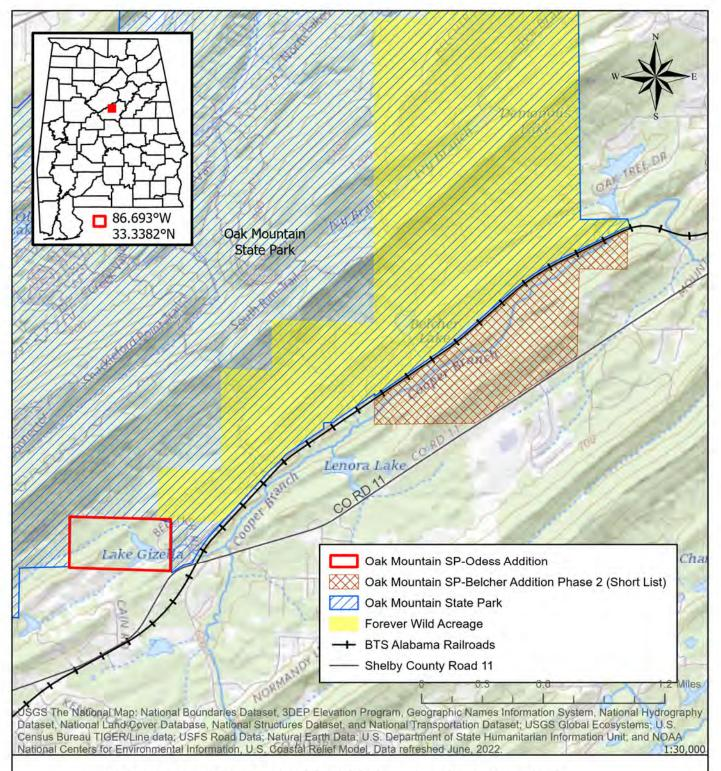


OAK MTN. STATE PARK-BELCHER ADDITION PHASE 2

~277 acres

Shelby County T19S R01W Chelsea USGS Quadrangle

This map is for general overview information purposes only and, accordingly, should not be utilized or otherwise relied upon for any purpose. The Alabama Department of Conservation and Natural Resources and its affiliates assume no responsibility for any inaccuracies as to boundary lines, parcel ownership or other information contained within or depicted on the map.



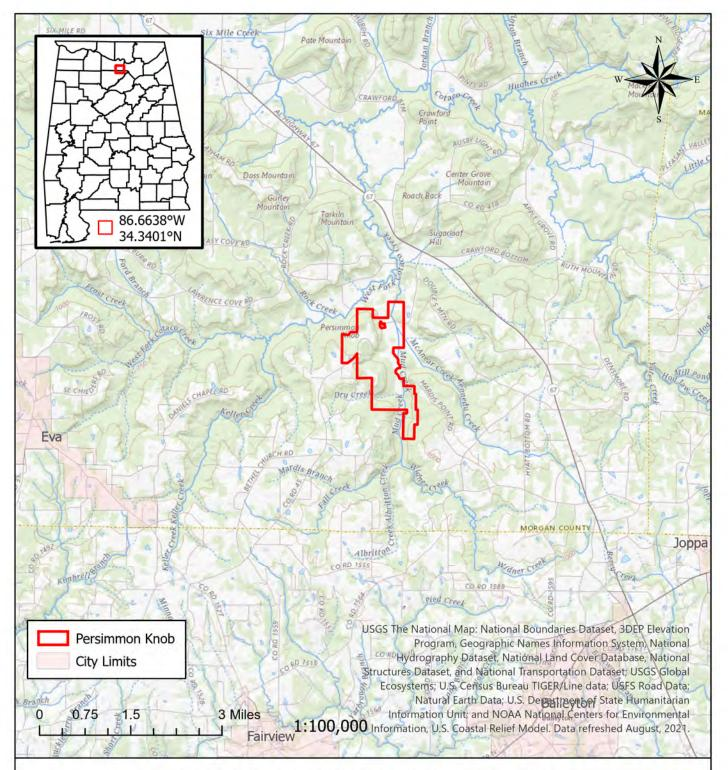
OAK MTN. STATE PARK-ODESS ADDITION

~81 acres

Shelby County T20S R02W Chelsea USGS Quadrangle

This map is for general overview information purposes only and, accordingly, should not be utilized or otherwise relied upon for any purpose. The Alabama Department of Conservation and Natural Resources and its affiliates assume no responsibility for any inaccuracies as to boundary lines, parcel ownership or other information contained within or depicted on the map.

Jo.Lewis 7/20/2022

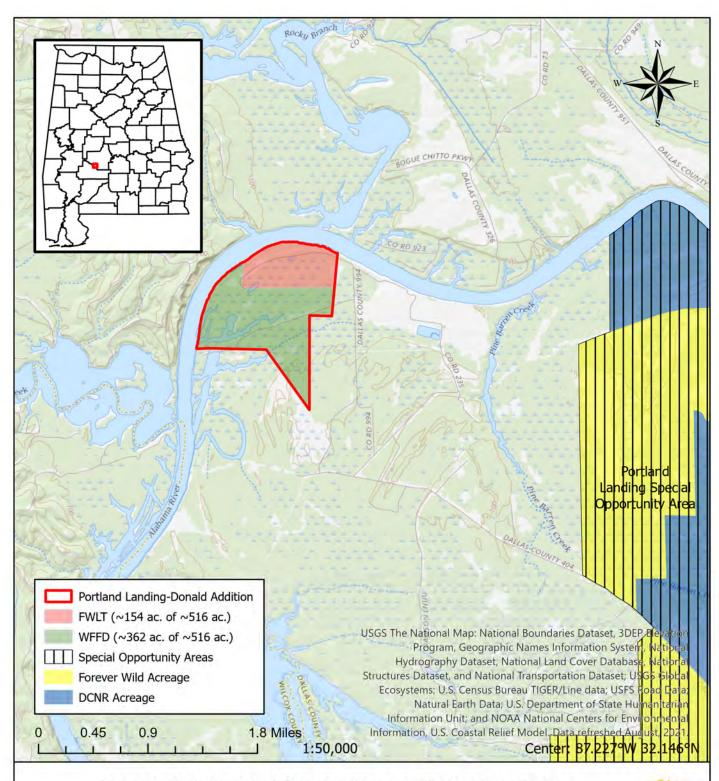


PERSIMMON KNOB

~854 acres

Morgan County T08S R01W Lawrence Cove USGS Quadrangle





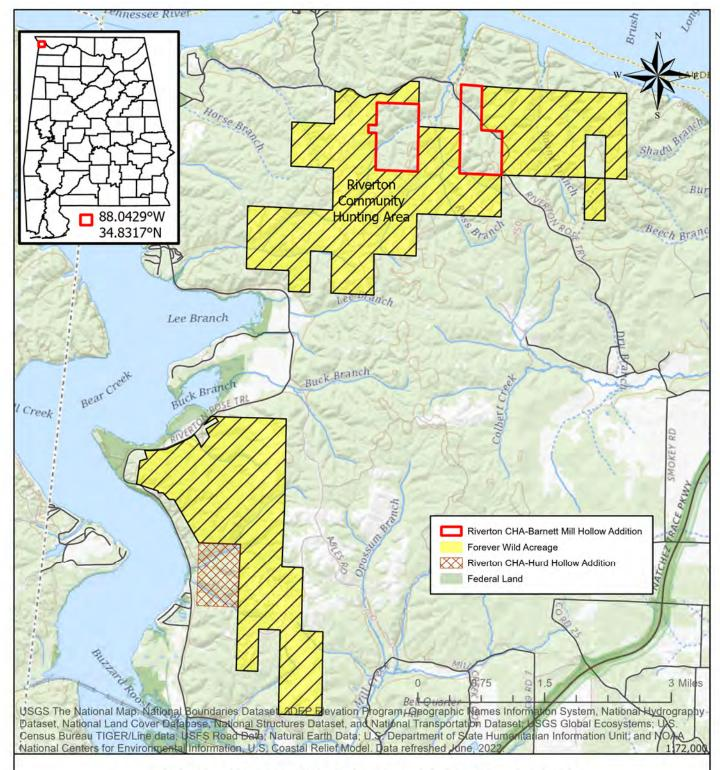
PORTLAND LANDING SOA-DONALD ADDITION

~154 ac. of ~516 acres

Dallas County

T14N R08E

Tasso USGS Quadrangle



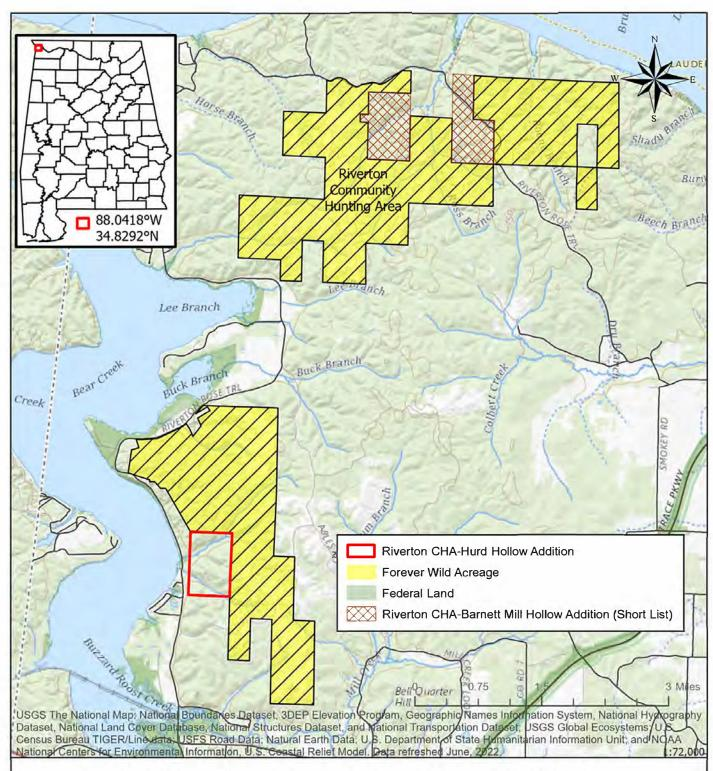
RIVERTON CHA-BARNETT MILL HOLLOW ADDITION

~507 acres

Colbert County T02S R14W Margerum and Waterloo USGS Quadrangles

This map is for general overview information purposes only and, accordingly, should not be utilized or otherwise relied upon for any purpose. The Alabama Department of Conservation and Natural Resources and its affiliates assume no responsibility for any inaccuracies as to boundary lines, parcel ownership or other information contained within or depicted on the map.

Jo.Lewis 7/11/2022

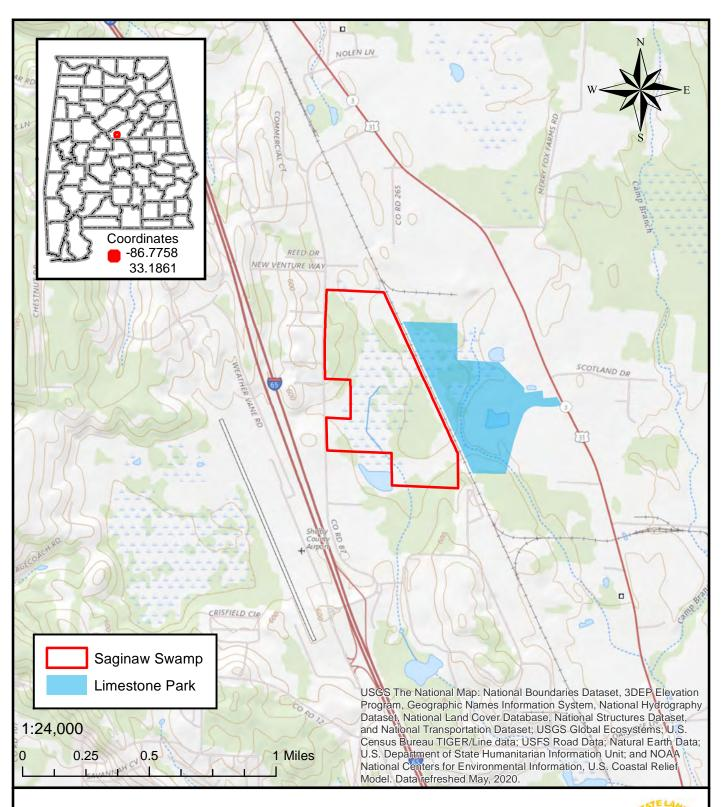


RIVERTON CHA-HURD HOLLOW ADDITION

~235 acres

Colbert County T03S R15W Margerum and Waterloo USGS Quadrangles

This map is for general overview information purposes only and, accordingly, should not be utilized or otherwise relied upon for any purpose. The Alabama Department of Conservation and Natural Resources and its affiliates assume no responsibility for any inaccuracies as to boundary lines, parcel ownership or other information contained within or depicted on the map.



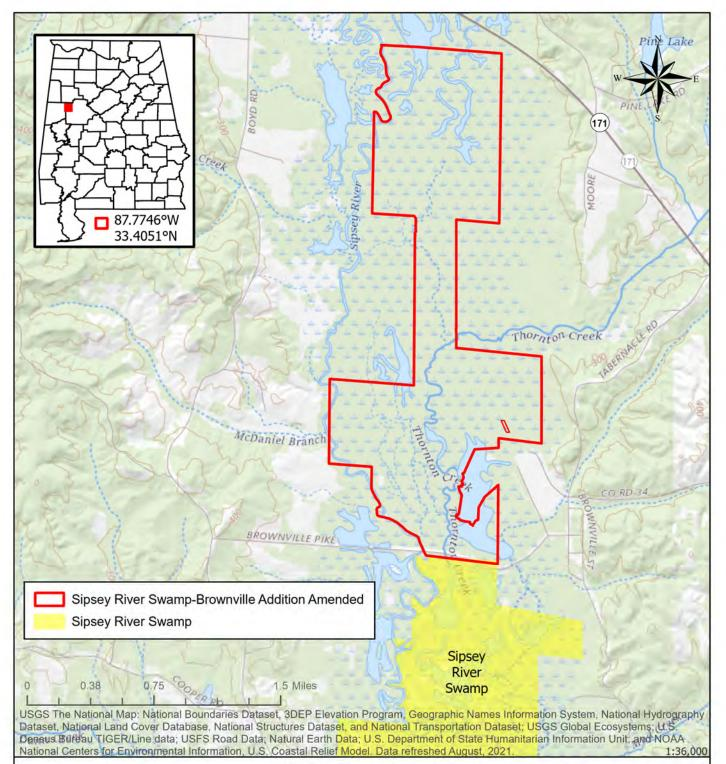
SAGINAW SWAMP

~ 160 acres

Shelby County

Alabaster USGS Quad T21S R02W





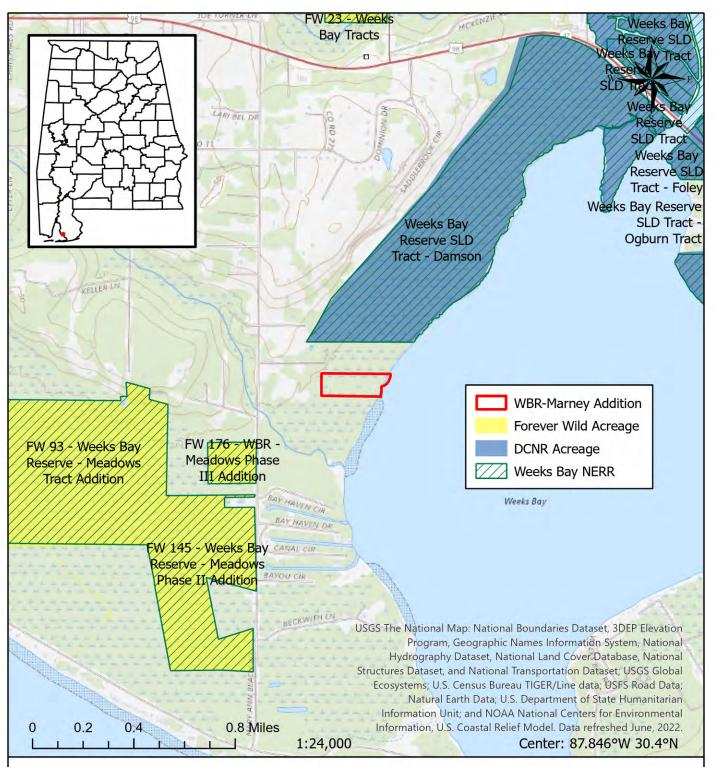
SIPSEY RIVER SWAMP-BROWNVILLE ADDITION AMENDED

~1,212 acres

Tuscaloosa County T19S R12W Brownville USGS Quadrangle

This map is for general overview information purposes only and, accordingly, should not be utilized or otherwise relied upon for any purpose. The Alabama Department of Conservation and Natural Resources and its affiliates assume no responsibility for any inaccuracies as to boundary lines, parcel ownership or other information contained within or depicted on the map.

Jo.Lewis 4/21/2022

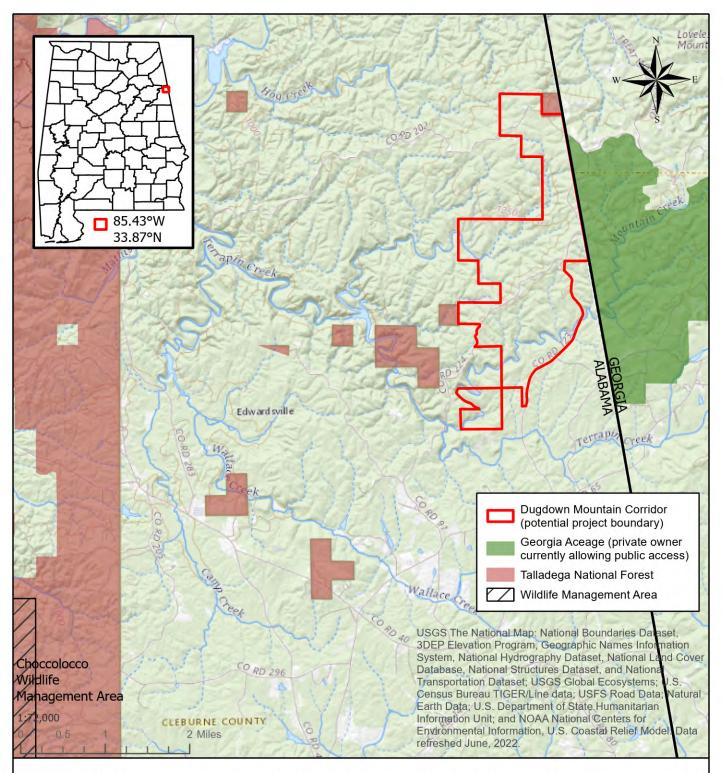


WEEKS BAY RESERVE-MARNEY ADDITION

~14 acres

Baldwin County T07S R02E Magnolia Springs USGS Quadrangle





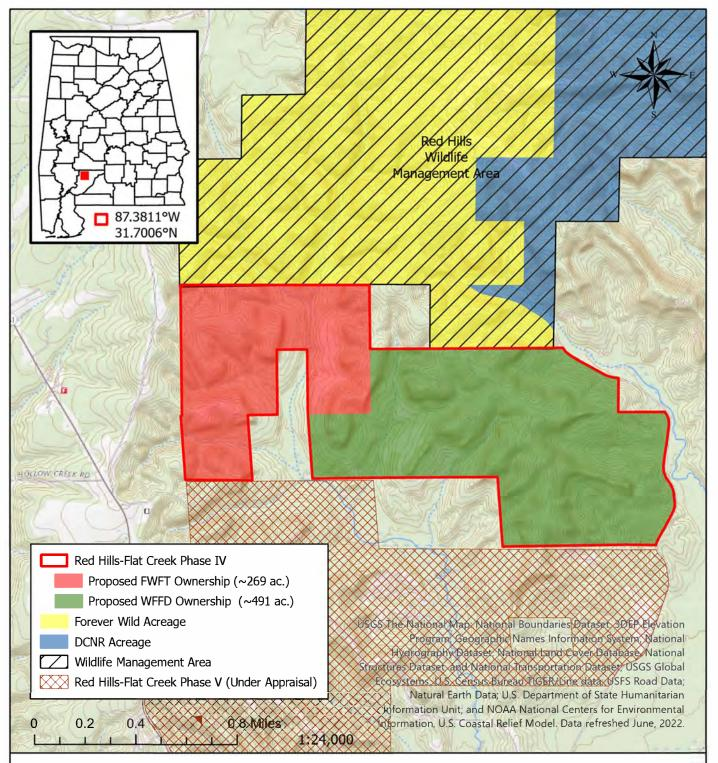
DUGDOWN MOUNTAIN CORRIDOR

~1,984 acres

Cleburne County T13S R12E Borden Springs and Oak Level USGS Quadrangles

This map is for general overview information purposes only and, accordingly, should not be utilized or otherwise relied upon for any purpose. The Alabama Department of Conservation and Natural Resources and its affiliates assume no responsibility for any inaccuracies as to boundary lines, parcel ownership or other information contained within or depicted on the map.

Jo.Lewis 7/25/2022



RED HILLS-FLAT CREEK PHASE IV

~269 acres of 760 acres

Monroe County T09N R07E and T08N R07E Franklin and Natchez USGS Quadrangles

