

LILLIAN SWAMP BLACKWATER ADDITIONS

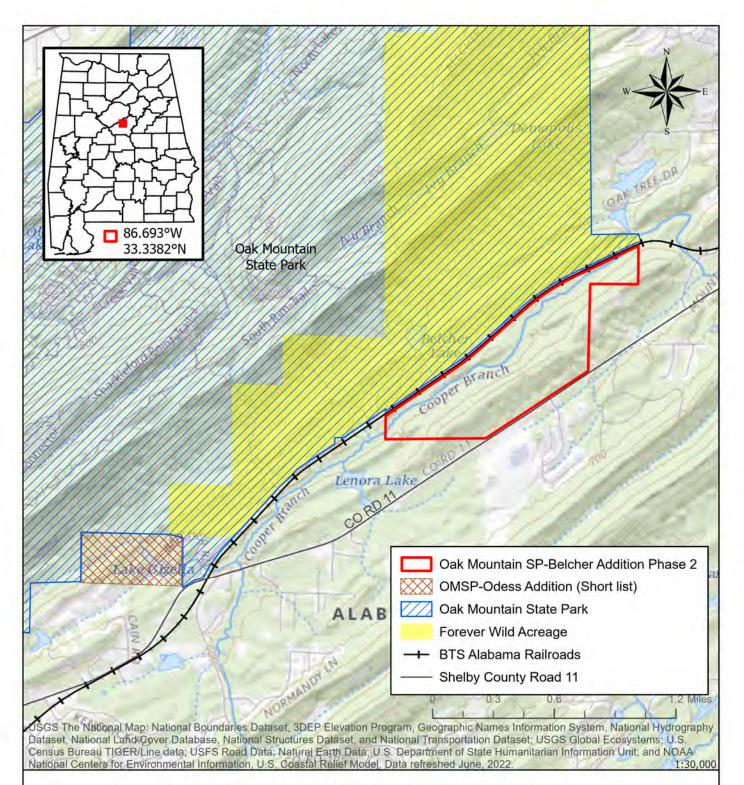
~376 acres

T07S R06E Baldwin County Lillian USGS Quadrangle

This map is for general overview information purposes only and, accordingly, should not be utilized or otherwise relied upon for any purpose. The Alabama Department of Conservation and Natural Resources and its affiliates assume no responsibility for any inaccuracies as to boundary lines, parcel ownership or other information contained within or depicted on the map. Jo.Lewis

Forever Wild Board Meeting Tab 3 - Page 2

10/18/2022



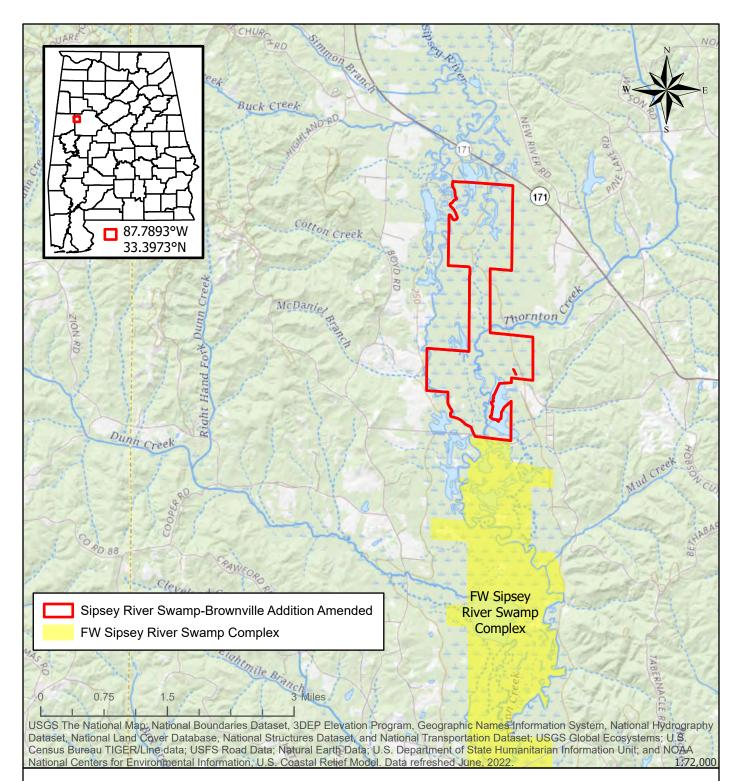
OAK MTN. STATE PARK-BELCHER ADDITION PHASE 2

~277 acres

Shelby County T19S R01W Chelsea USGS Quadrangle

This map is for general overview information purposes only and, accordingly, should not be utilized or otherwise relied upon for any purpose. The Alabama Department of Conservation and Natural Resources and its affiliates assume no responsibility for any inaccuracies as to boundary lines, parcel ownership or other information contained within or depicted on the map.

Jo.Lewis 7/20/2022



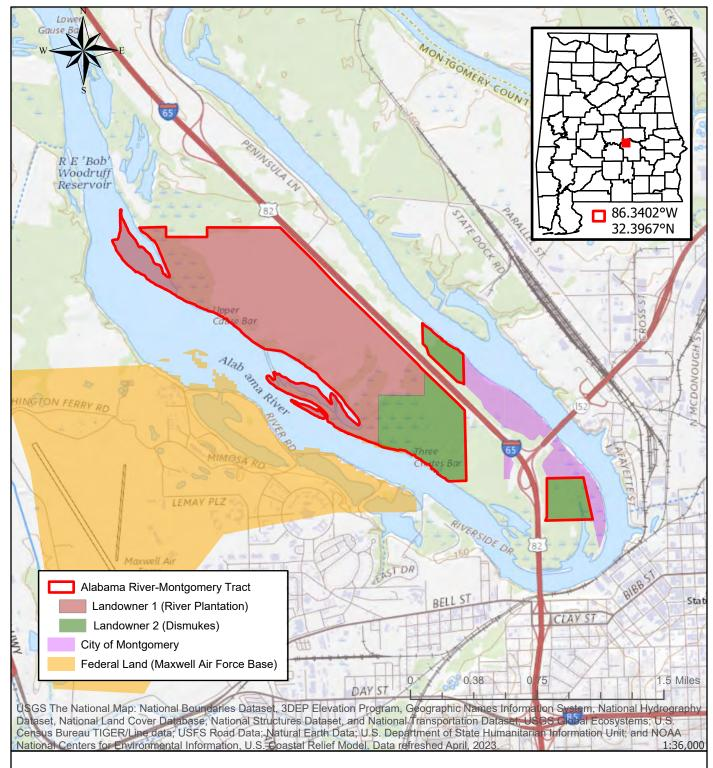
SIPSEY RIVER SWAMP-BROWNVILLE ADDITION AMENDED

~1,212 acres

Tuscaloosa County T19S R12W Brownville USGS Quadrangle

This map is for general overview information purposes only and, accordingly, should not be utilized or otherwise relied upon for any purpose. The Alabama Department of Conservation and Natural Resources and its affiliates assume no responsibility for any inaccuracies as to boundary lines, parcel ownership or other information contained within or depicted on the map.

Jo.Lewis 10/18/2022



ALABAMA RIVER-MONTGOMERY TRACT

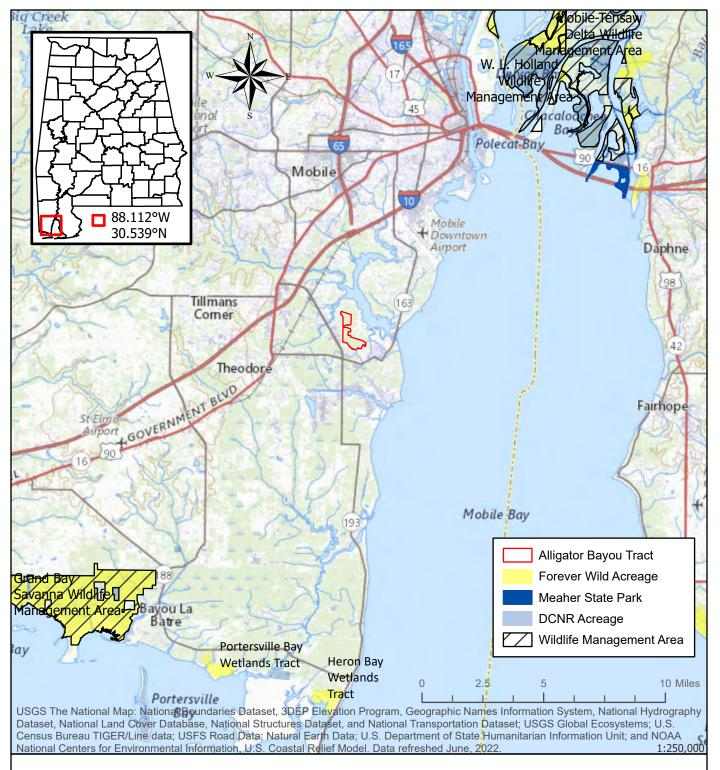
~797 acres

Montgomery County T16N R17E and T17N R17E

Montgomery North USGS Quadrangle

This map is for general overview information purposes only and, accordingly, should not be utilized or otherwise relied upon for any purpose. The Alabama Department of Conservation and Natural Resources and its affiliates assume no responsibility for any inaccuracies as to boundary lines, parcel ownership or other information contained within or depicted on the map.

Jo.Lewis 4/21/2023



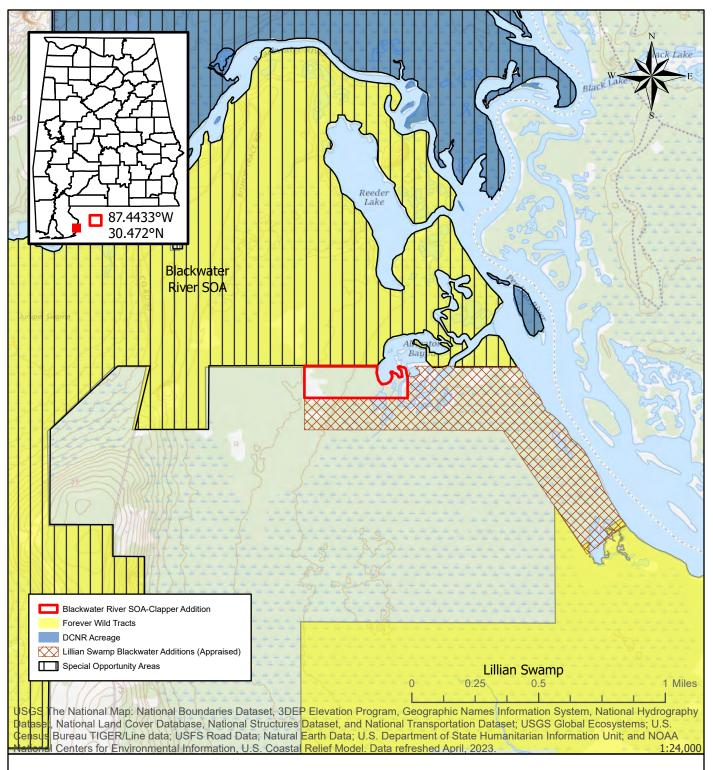
ALLIGATOR BAYOU

~383 acres

Mobile County T05S R01W Hollingers Island USGS Quadrangle

This map is for general overview information purposes only and, accordingly, should not be utilized or otherwise relied upon for any purpose. The Alabama Department of Conservation and Natural Resources and its affiliates assume no responsibility for any inaccuracies as to boundary lines, parcel ownership or other information contained within or depicted on the map.

Jo.Lewis 10/13/2022



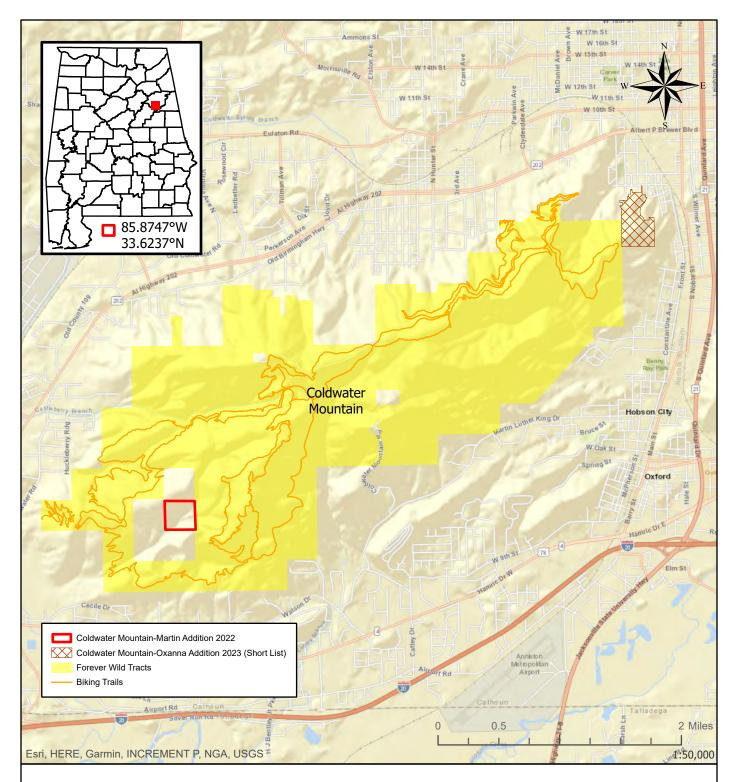
BLACKWATER RIVER SOA-CLAPPER ADDITION

~27 acres

Baldwin County T07S R06E Lillian USGS Quadrangle

This map is for general overview information purposes only and, accordingly, should not be utilized or otherwise relied upon for any purpose. The Alabama Department of Conservation and Natural Resources and its affiliates assume no responsibility for any inaccuracies as to boundary lines, parcel ownership or other information contained within or depicted on the map.

Jo.Lewis 4/18/2023



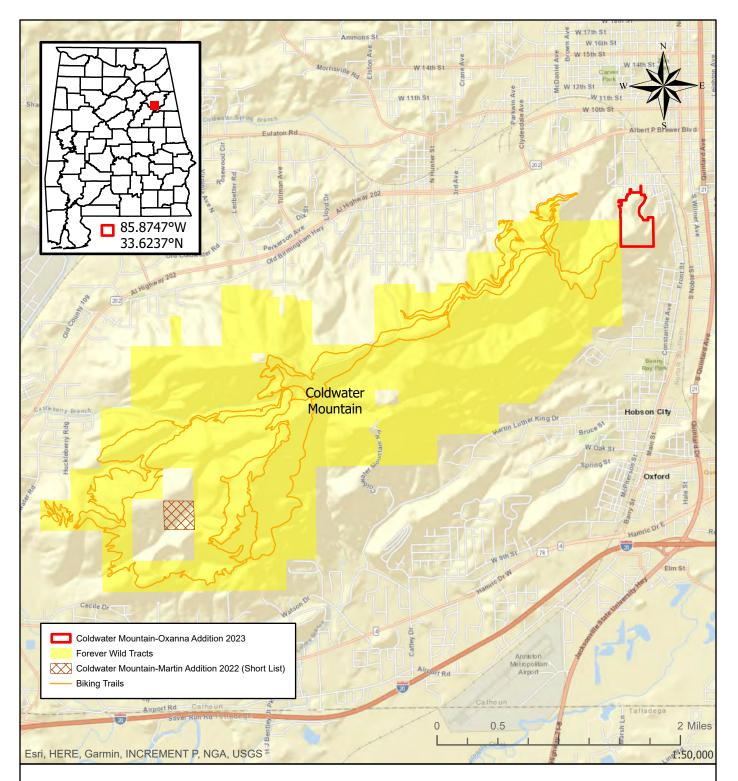
COLDWATER MOUNTAIN-MARTIN ADDITION 2022

~37 acres

Calhoun County T16S R07E Mumford USGS Quadrangle

This map is for general overview information purposes only and, accordingly, should not be utilized or otherwise relied upon for any purpose. The Alabama Department of Conservation and Natural Resources and its affiliates assume no responsibility for any inaccuracies as to boundary lines, parcel ownership or other information contained within or depicted on the map.

Jo.Lewis 4/13/2023



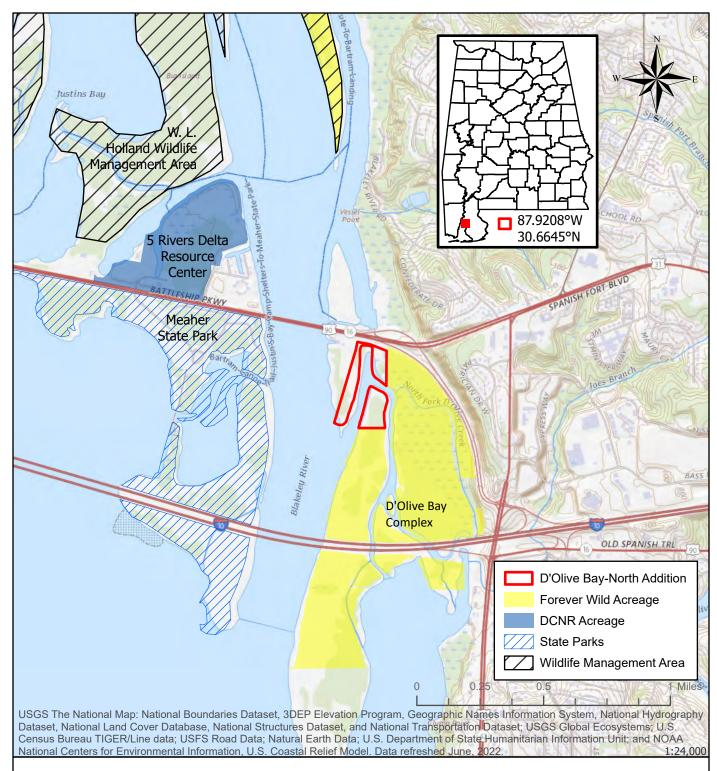
COLDWATER MOUNTAIN-OXANNA ADDITION 2023

~62 acres

Calhoun County T16S R08E Anniston USGS Quadrangle

This map is for general overview information purposes only and, accordingly, should not be utilized or otherwise relied upon for any purpose. The Alabama Department of Conservation and Natural Resources and its affiliates assume no responsibility for any inaccuracies as to boundary lines, parcel ownership or other information contained within or depicted on the map.

Jo.Lewis 4/13/2023



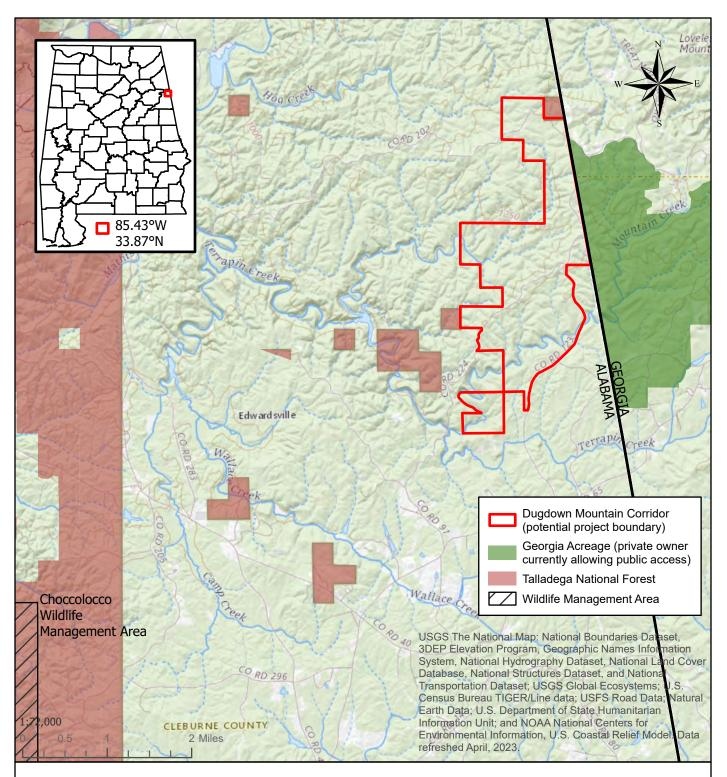
D'OLIVE BAY-NORTH ADDITION

~23 acres

Baldwin County T04S R02E Bridgehead USGS Quadrangle

This map is for general overview information purposes only and, accordingly, should not be utilized or otherwise relied upon for any purpose. The Alabama Department of Conservation and Natural Resources and its affiliates assume no responsibility for any inaccuracies as to boundary lines, parcel ownership or other information contained within or depicted on the map.

Jo.Lewis 10/18/2022



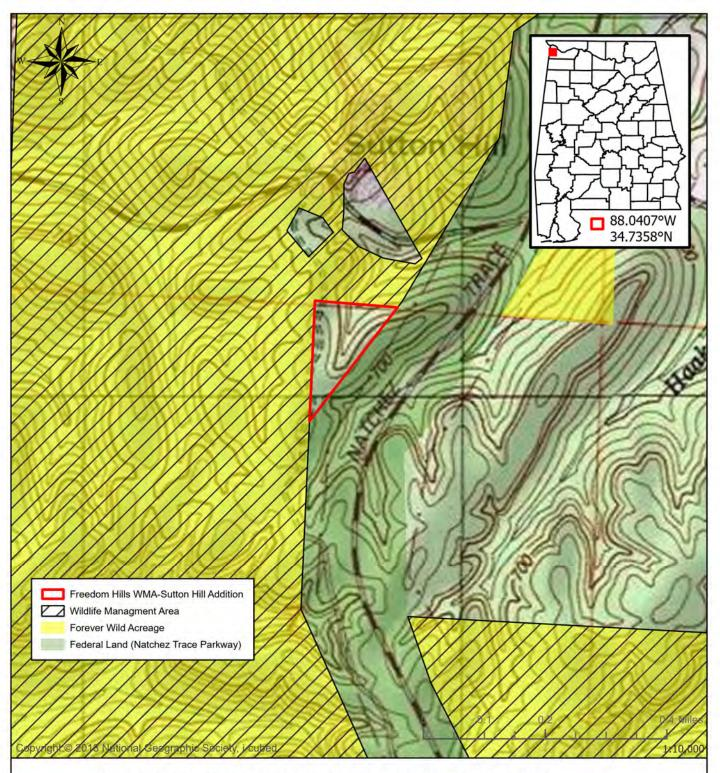
DUGDOWN MOUNTAIN CORRIDOR

~1,984 acres

Cleburne County T13S R12E Borden Springs and Oak Level USGS Quadrangles

This map is for general overview information purposes only and, accordingly, should not be utilized or otherwise relied upon for any purpose. The Alabama Department of Conservation and Natural Resources and its affiliates assume no responsibility for any inaccuracies as to boundary lines, parcel ownership or other information contained within or depicted on the map.

Jo.Lewis 4/7/2023



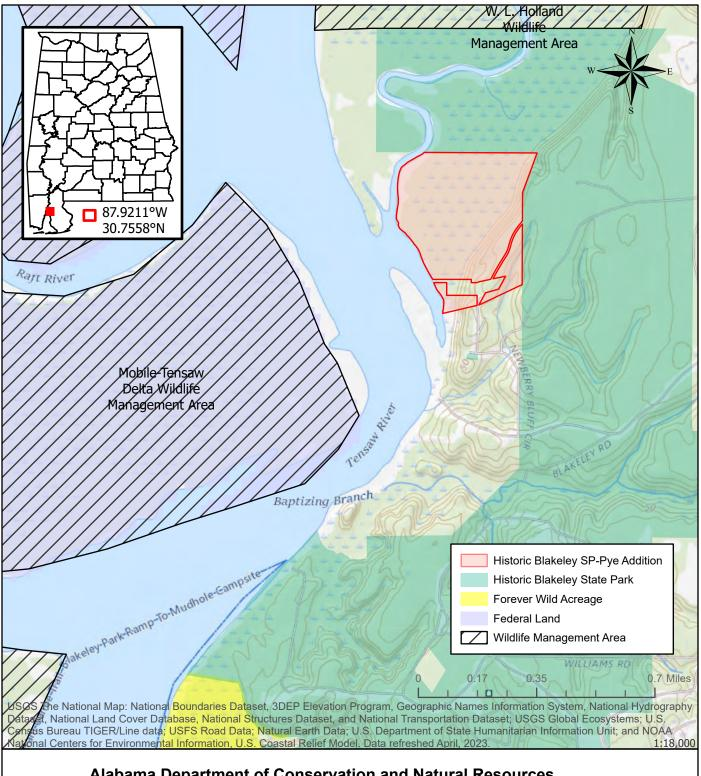
FREEDOM HILLS WMA-SUTTON HILL ADDITION

~17.1 acres

Colbert County T04S R14W Bishop USGS Quadrangle

This map is for general overview information purposes only and, accordingly, should not be utilized or otherwise relied upon for any purpose. The Alabama Department of Conservation and Natural Resources and its affiliates assume no responsibility for any inaccuracies as to boundary lines, parcel ownership or other information contained within or depicted on the map.

Ashley.Peter21/2023



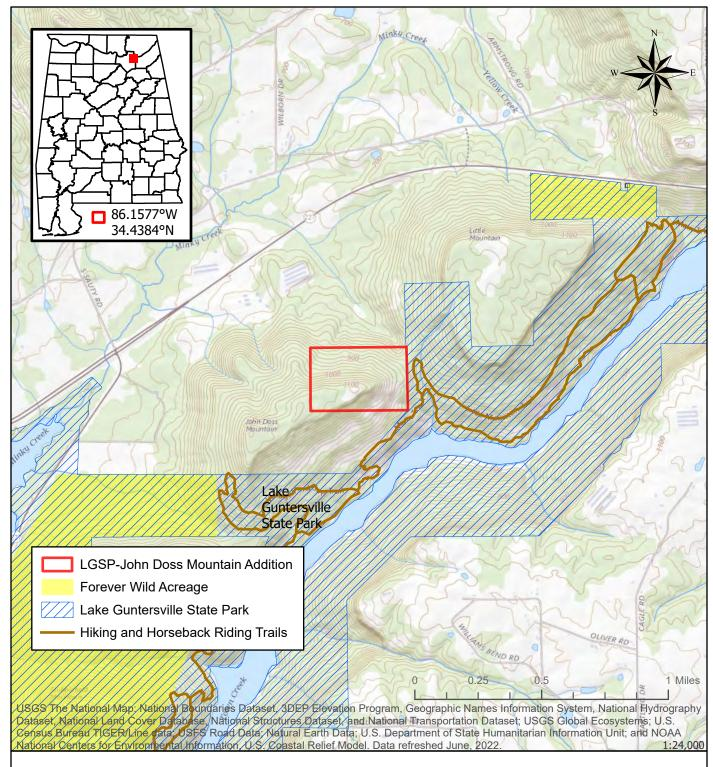
HISTORIC BLAKELEY SP-PYE ADDITION

~85 acres

Baldwin County T03S R02E
Bridgehead and Hurricane USGS Quadrangle

This map is for general overview information purposes only and, accordingly, should not be utilized or otherwise relied upon for any purpose. The Alabama Department of Conservation and Natural Resources and its affiliates assume no responsibility for any inaccuracies as to boundary lines, parcel ownership or other information contained within or depicted on the map.

Jo.Lewis 4/21/2023



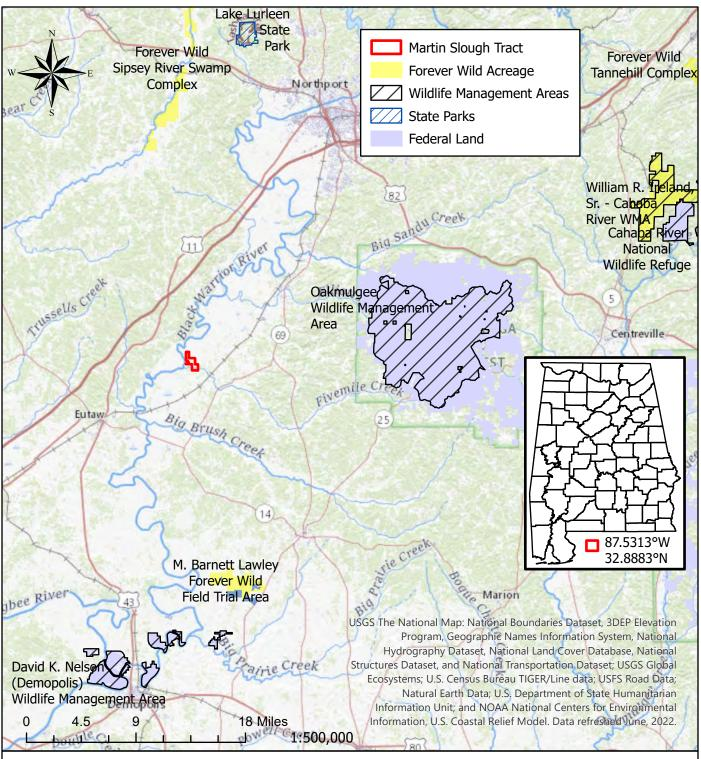
LAKE GUNTERSVILLE SP-JOHN DOSS MOUNTAIN ADDITION

~60 acres

Marshall County T07S R05E Columbus City USGS Quadrangle

This map is for general overview information purposes only and, accordingly, should not be utilized or otherwise relied upon for any purpose. The Alabama Department of Conservation and Natural Resources and its affiliates assume no responsibility for any inaccuracies as to boundary lines, parcel ownership or other information contained within or depicted on the map.

Jo.Lewis 3/29/2023



Alabama Department of Conservation and Natural Resources Forever Wild Nomination MARTIN SLOUGH TRACT

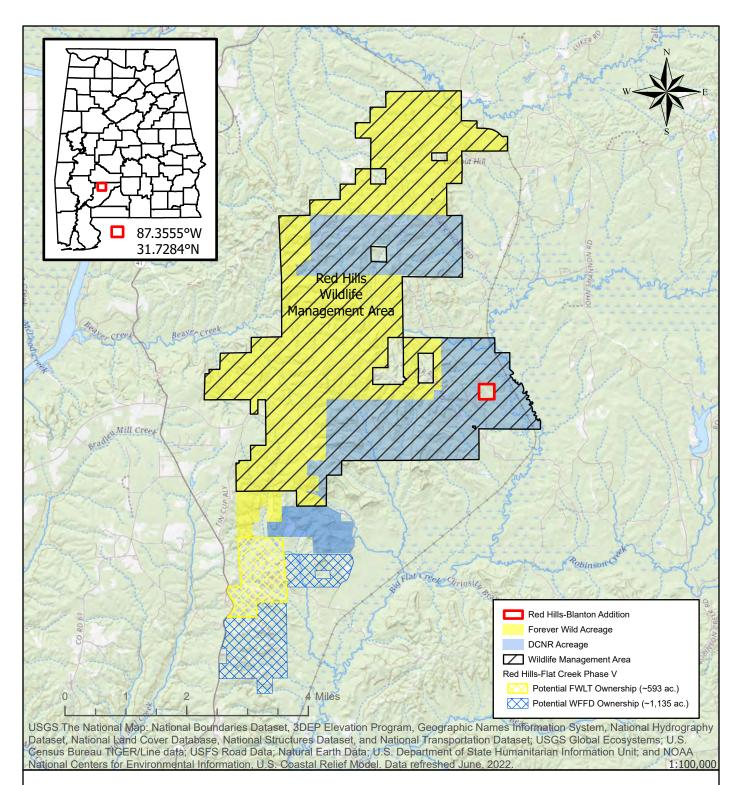
~429 acres

Hale County T22N R03E Knoxville and Moundville West USGS Quadrangles

This map is for general overview information purposes only and, accordingly, should not be utilized or otherwise relied upon for any purpose. The Alabama Department of Conservation and Natural Resources and its affiliates assume no responsibility for any inaccuracies as to boundary lines, parcel ownership or other information contained within or depicted on the map.

10/14/2022

Jo.Lewis



RED HILLS-BLANTON ADDITION

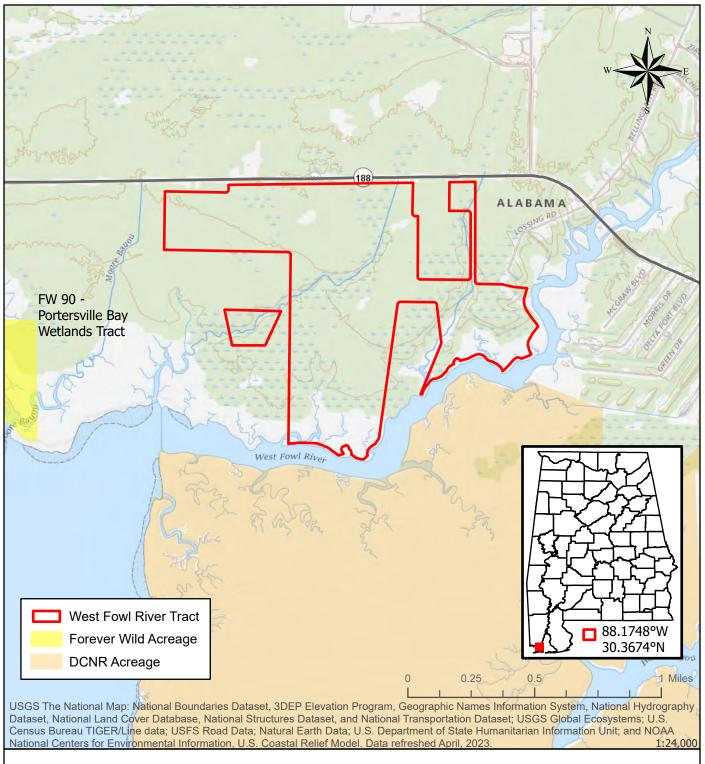
~40 acres

Monroe County T09N R07E Natchez USGS Quadrangle

This map is for general overview information purposes only and, accordingly, should not be utilized or otherwise relied upon for any purpose. The Alabama Department of Conservation and Natural Resources and its affiliates assume no responsibility for any inaccuracies as to boundary lines, parcel ownership or other information contained within or depicted on the map.

Jo.Lewis

1/10/2023



WEST FOWL RIVER TRACT

~525 acres

Mobile County T08S R02W Coden and Heron Bay USGS Quadrangle

This map is for general overview information purposes only and, accordingly, should not be utilized or otherwise relied upon for any purpose. The Alabama Department of Conservation and Natural Resources and its affiliates assume no responsibility for any inaccuracies as to boundary lines, parcel ownership or other information contained within or depicted on the map.

Jo.Lewis 4/24/2023